Mobility Committee May 11, 2023


ZILKER METROPOLITAN VISION PLAN



DESIGNWORKSHOP

ZILKER PARK: AN AUSTIN TREASURE







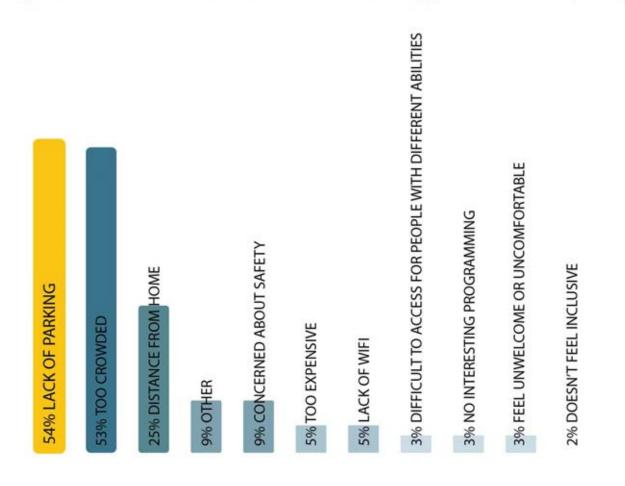


CALL TO ACTION

How well are the following facilities or amenities meeting your and your family's needs?

NATURAL AREAS	80%	12%	8%
	MEET NEEDS	DOES NOT MEET NEEDS	NO OPINION
PARKING AREAS	45%	46%	9%
	MEET NEEDS	DOES NOT MEET NEEDS	NO OPINION
PICNIC AREAS	59%	17%	24%
	MEET NEEDS	DOES NOT MEET NEEDS	NO OPINION
SPORT COURTS OR FIELDS	45%	15%	40%
	MEET NEEDS	DOES NOT MEET NEEDS	NO OPINION
TRAILS	79%	13%	7%
	MEET NEEDS	DOES NOT MEET NEEDS	NO OPINION
WATER ACCESS POINTS	34%	22%	44%
FOR PERSONAL WATERCRAFT	MEET NEEDS	DOES NOT MEET NEEDS	NO OPINION
WATERFRONT VIEWING AREAS	60%	22%	18%
	MEET NEEDS	DOES NOT MEET NEEDS	NO OPINION





54% Lack of Parking





CALL TO ACTION

Bicycle infrastructure on Azie Morton is badly needed to access the springs safely...

> ACCESSIBILITY. ACCESSIBILITY. ACCESSIBILITY...

Barton Springs is a true Austin jewel. Ensure that it remains very easy to access...

a dedicated bike lane...

EROSION/ COMPACTION ALONG CREEK BANK

What We Heard The Zilker Park Vision Plan Should Address

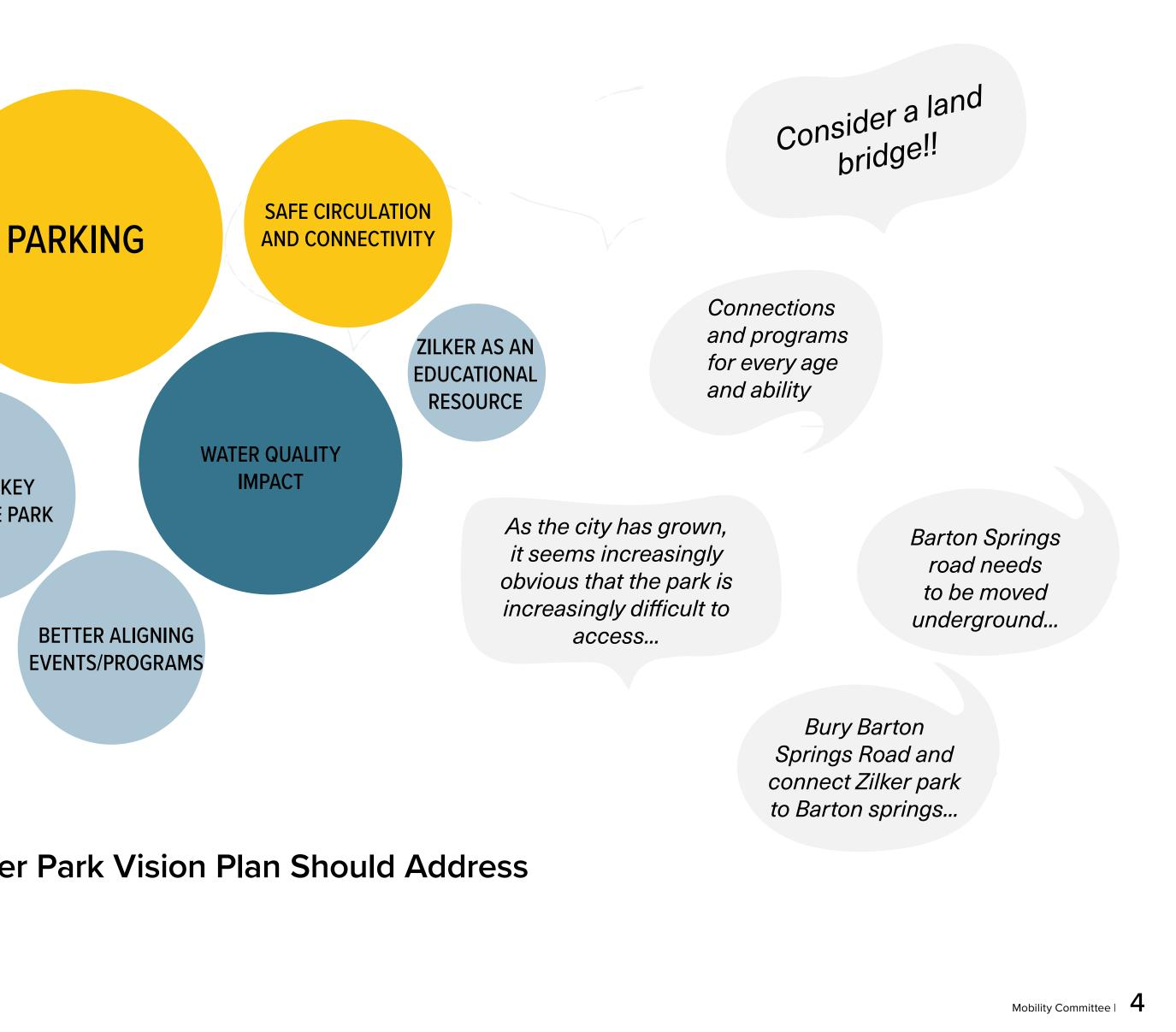
CLIMATE CHANGE, **INCLUDING URBAN** HEAT ISLAND **EFFECT**

CLEAR

WAYFINDING

RESTORING KEY AREAS OF THE PARK

Add more parking.



WHAT IS A VISION PLAN?

What it is

Outlines the long-term vision, principles, goals, and strategies for the enhancement, management, and operation of Zilker Park

What it is <u>not</u>

Detailed design or construction plans

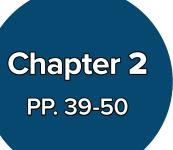
Detailed plans for day to day park management and maintenance

Detailed budgeting for park enhancements



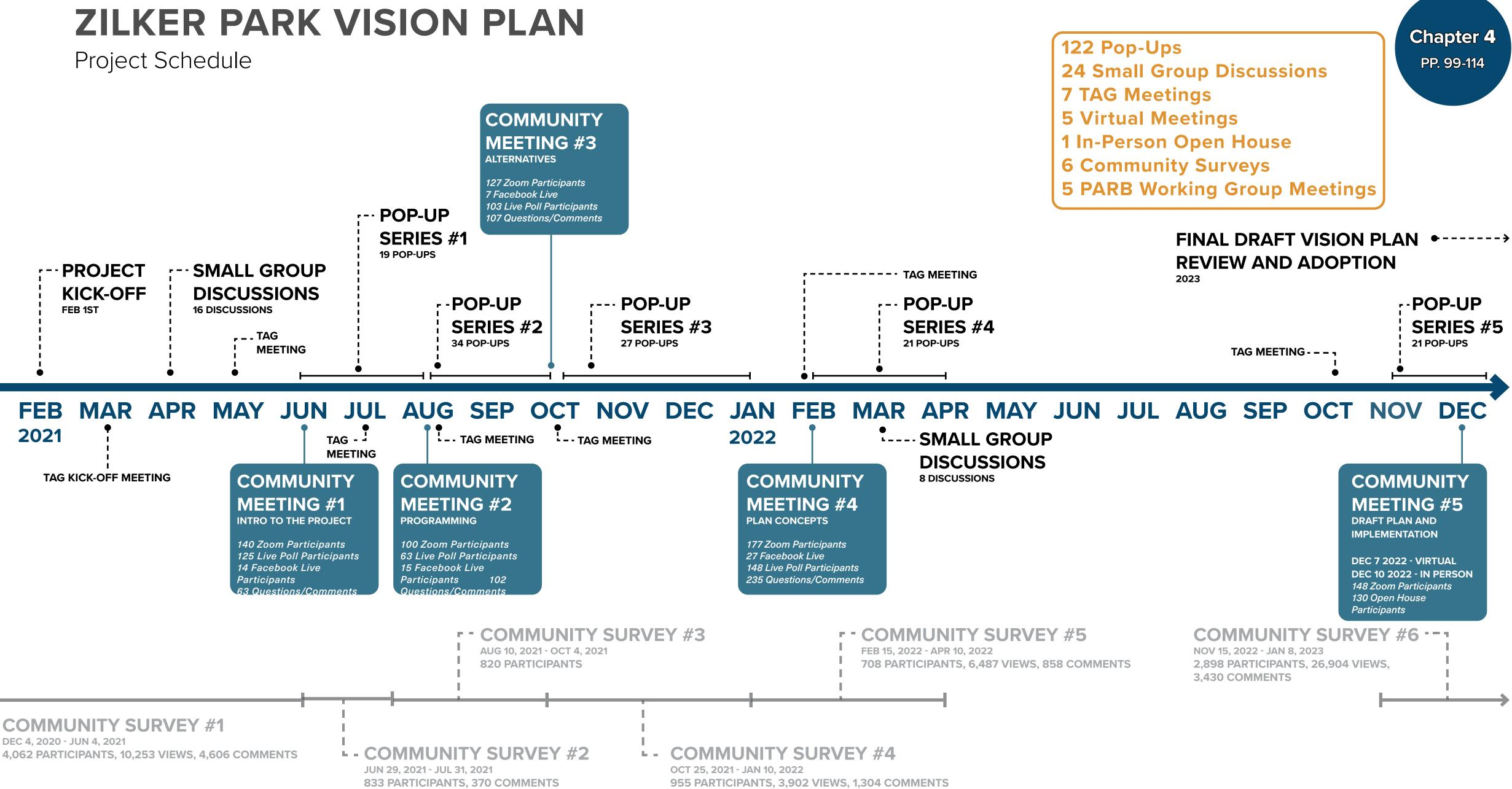
GUIDING PRINCIPLES AND GOALS











Mobility Committee



DRAFT ZILKER PARK VISION PL Overall



3

Accessibility



Equity, Diversity, and Inclusion





NATURE PRESERVE

ICBETH Creation Center

NATURE TRAILS

GIRL SCOUT



RESTORED WOODLAND

IN NATURE AND ENCE CENTER

NATURAL AREA

RESTORED WOODLAND

ZILKER Botanical garder

DISC GOLF AREA

SUNSHIN CAMP

VIOLET CF

WELCOME PLAZA

GREAT LAWN

EXTERNAL SHUTTLE CONNECTING TRANSPORTATION HUBS AND EXTERNAL PARKING GARAGES





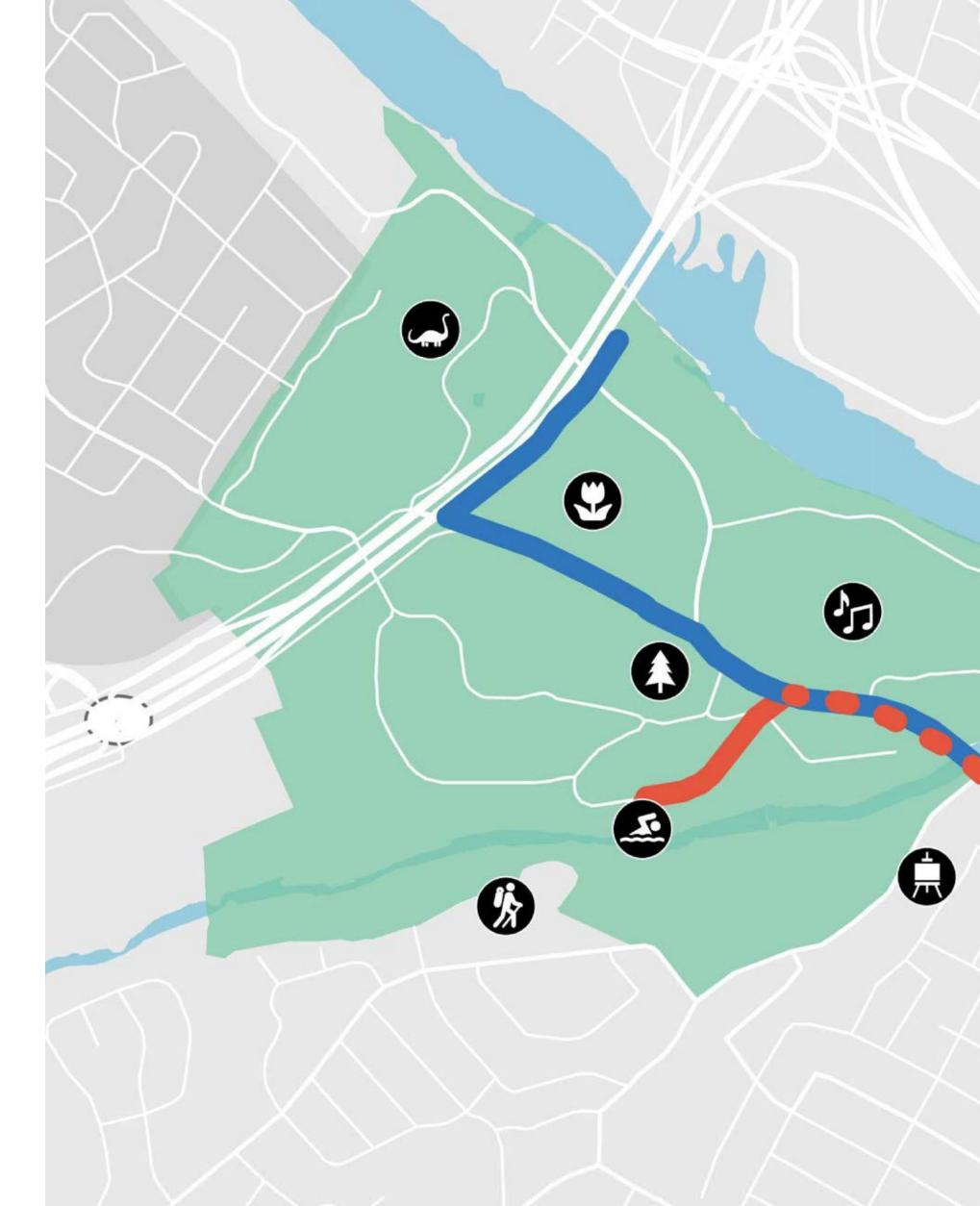
Accessibility




Equity, Diversity, and Inclusion







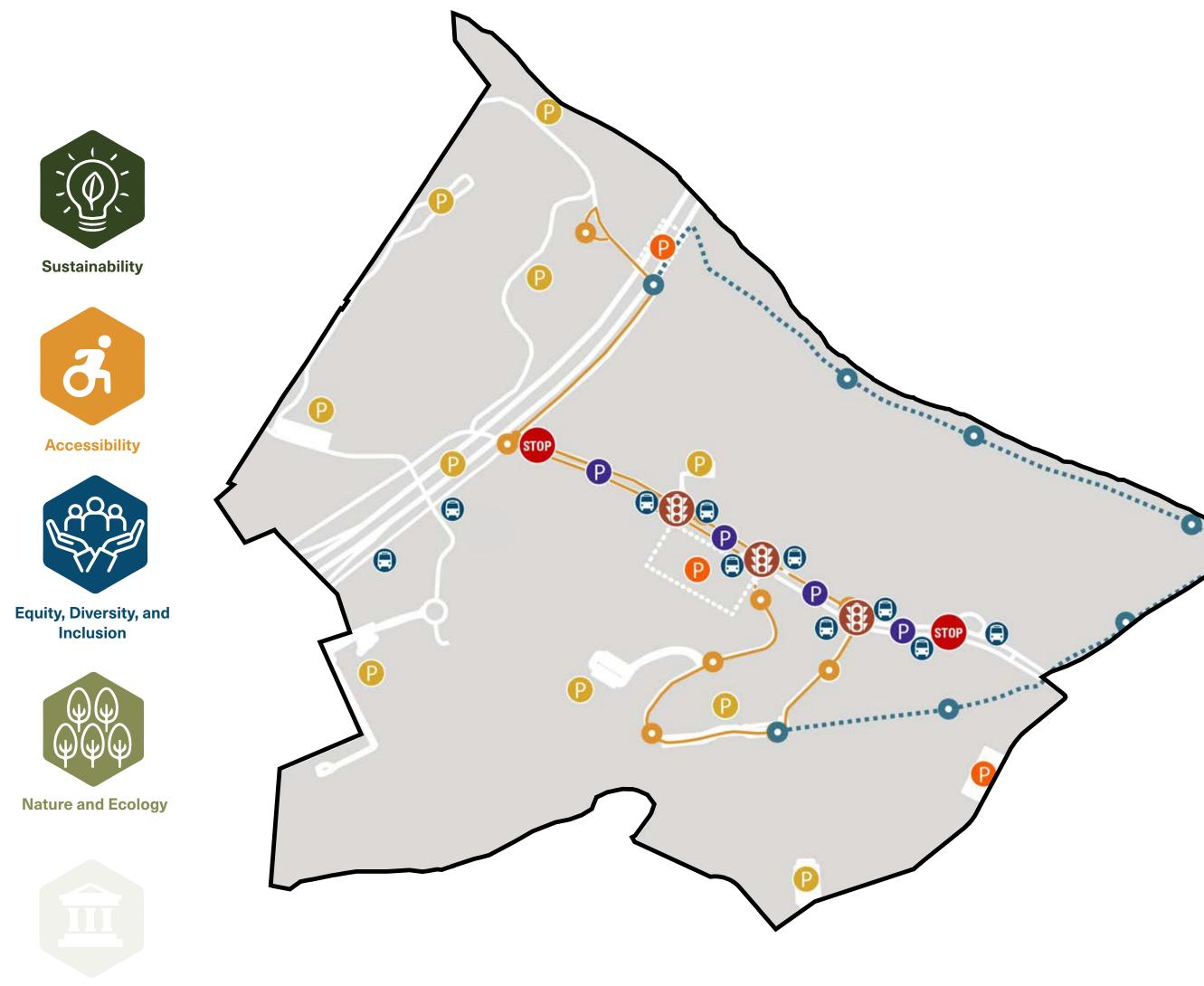


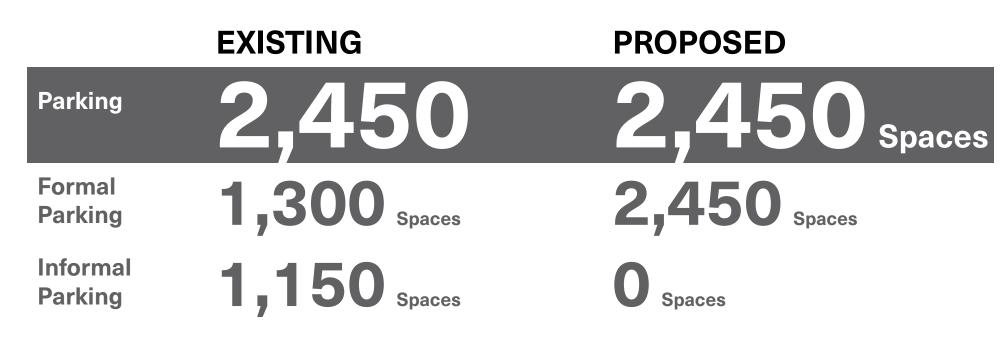
E/

JPK.

Ð

ACCESSIBILITY AND MOBILITY VEHICULAR CIRCULATION







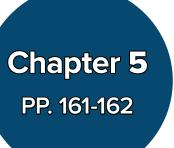


Vehicular Stop Sign

CapMetro Stop







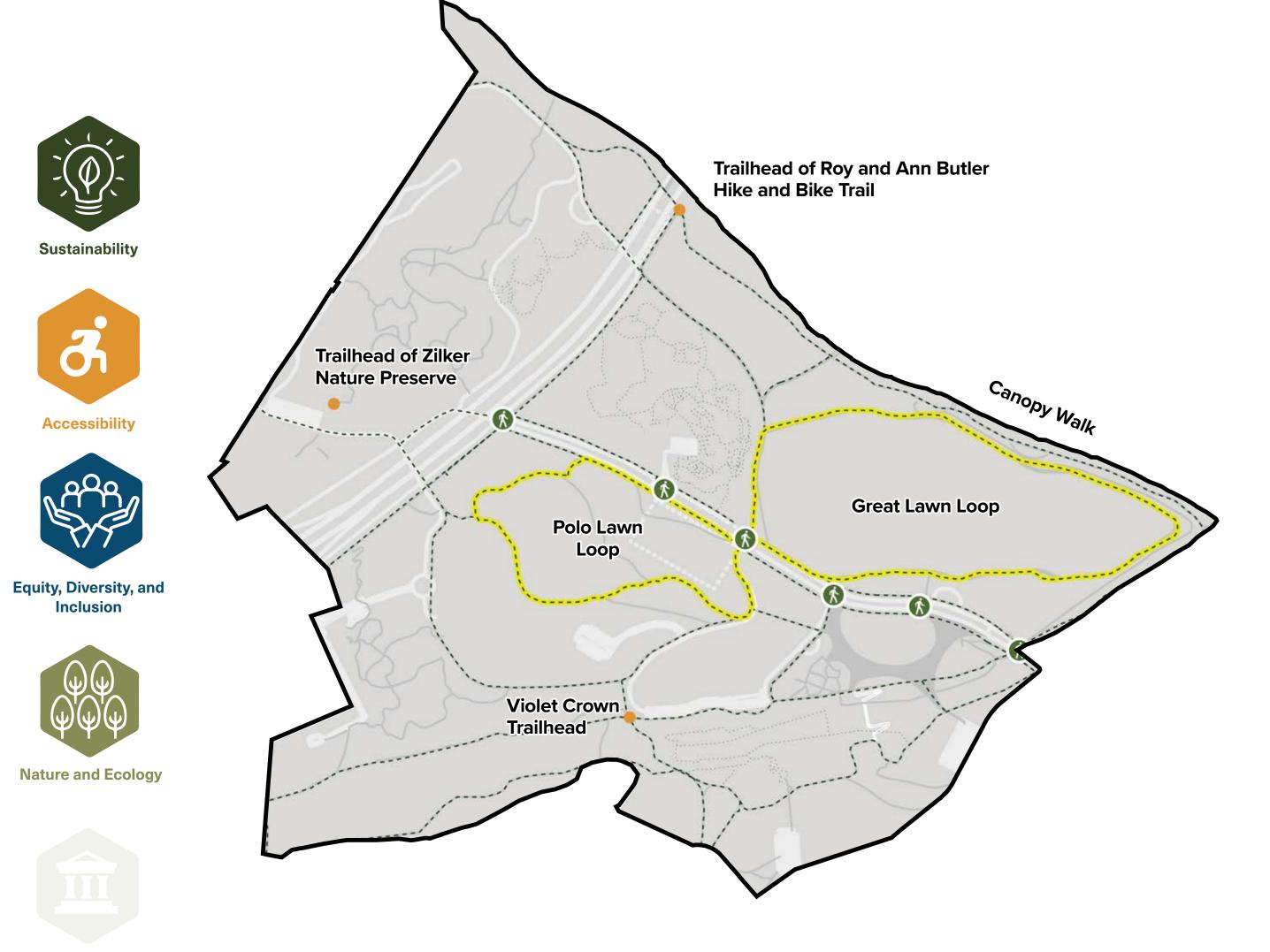








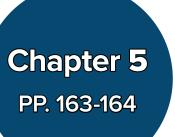
ACCESSIBILITY AND MOBILITY PEDESTRIAN AND BIKE CIRCULATION





Canopy Walk in Serralves Park. Source: https://scalemag.online/architecture/the-canopy-walkway-in-serralves-park/











Equity, Diversity, and Inclusion





PEDESTRIAN ······ UNDERPASS

ARATEDRO D

ZILKER CLUB HOU

NATURE PRESERVE

USTIN NATURE AND SCIENCE CENTER

RESTORED WOODLAND

LADY BIRD LAKE

MAINTENANCE AREA OR DEPOT FOR ZILKER EAGLE **3** TRAILHEAD OF ROY AND ANN 3 🙉 BUTLER HIKE AND BIKE TRAIL

ROWING DOCK

NATURAL AREA

ZILKER = BOTANICAL GARDEN

RESTORED WOODLAND







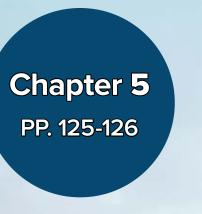


Equity, Diversity, and Inclusion

















Equity, Diversity, and Inclusion





TRAILHEAD OF ZILKER NATURE PRESERVE TRAIL

PICNIC AREA

DISC GOLF AREA

PEDESTR Bridge

DISC GOLF AREA

MAINTENANCE FACILITY

NATURAL AREA

ZILKER BOTANICAL GARDEN

RESTORED WOODLAND

CONCESSION ----

DISC GOLF Warm-up Area

C PAHDRUBR

HILDREN'S Play **SPORTS** FIELD VOLLEYBALL AR

NFO CENTE

ZILKER HILLSIDE THEATER

GREAT LAWN

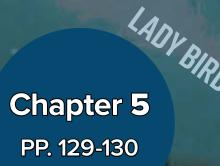
ENTRANCE TO Parking garage

MOON TOWER

NEW ENTRY ROAD TO SUNSHINE CAMP

ROCK GARDEN

SUNSHINE CAMP





ROCK ISLAND



BARTON SPRINGS RE



Sustainability



Accessibility



Equity, Diversity, and Inclusion





ZILKER LAND BRIDGE





Sustainability



Accessibility



Equity, Diversity, and Inclusion





RESTORED WOODLAND ZILKER HILLSIDE **ROCK ISL** THEATER 용 💰 🎯 🏛 MOON TOWER BARTON SPRINGS RD In Sta ENHANCED RUGBY FIELD 82 TERRAGE ZILKER PARK BOAT RENTALS **BARTON SPRINGS SPILLWAY**

PECAN GROVE Picnic Area

MAINTENANCE AREA OR DEPOT FOR ZILKER EAGLE



LADY BIRD LAKE

LOU NEFF POINT

GREAT LAWN

CONCESSION

G RE

OCATED PEDI

ZILKER HILLSIDE THEATER

De





Accessibility



Equity, Diversity, and Inclusion







Sustainability



Accessibility



Equity, Diversity, and Inclusion





POLO FIELD

DISC GOLF AREA

ANDREW ZILKER RD

NEW ENTRY ROAD TO SUNSHINE CAMP

VIOLET CROWN

SOUTH PICNIC AREA



BARTON SPRINGS SPILLWAY





Accessibility



Equity, Diversity, and Inclusion













Equity, Diversity, and Inclusion





MCBETH RECREATION CENTER

SCOUT

CABIN

GIRL SCOUT CABIN

BARTON CREEK

CONCESSION --

CHILDREN'S

କ୍ଷିକ୍ଷ

DISC GOLF Warm-up Area

VOLLEYE

DISC GOLF AREA

SUNSHIN

CAMP

COUR

BARTON SPRINT

PLAYG

MOON TOWER

MAINTENANCE FACILITY

DISC GOLF AREA

NEW ENTRY ROAD TO SUNSHINE CAMP

VIOLET CROWN TRAILHEAD

CROWN TRAIL

SOUTH PICNIC ARE

COLUMBUS DR

NATURE TRAILS









Equity, Diversity, and Inclusion







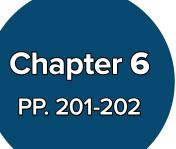
IMPLEMENTATION PROJECTS

ADMINISTRATION

ACC	

ANNUAL BUDGET/ MAINTENANCE REVIEW	ZILKER PARK UMBRELLA ORGANIZATION	STRATFORD DR REALIGNMENT	ADDITIONAL AND RELOCATION OF BRIDGES ALONG BARTON CREEK	CLOSING ANDREW ZILKER ROAD FOR VEHICLES
DIVERSE VENDORS AND OFFERINGS	DEPARTMENTAL PARTNERSHIPS	ZILKER TRAILHEAD	CLOSING LOU NEFF ROAD	PED/BIKE BRIDGE ON LBL
ESTABLISHING	ESTABLISHING			EXTENDED ZILKER EAGLE ROUTE
PARTNERSHIPS		CANOPY WALK	INTERNAL SHUTTLE	PARKING GARAGE(S)
	ICT	REMOVAL OF SURFACE PARKING	ADDITIONAL TRAILS	
ECOLOGICAL UPI	_IFI		BARTON SPRINGS ROAD	NEW TRAILHEAD TO NATURE PRESERVE
DRAINAGE IMPROVEMENTS	RESTORATION OF LANDFILL AREA	UNDERGROUND PARKING GARAGE		EXTERNAL SHUTTLE
RESTORATION OF OLD ZILKER HILLSIDE AREA	MITIGATION OF EROSION ISSUES	FACILITY/PROGR/	AM	
INVASIVE PLANT CONTROL	RESTORATION OF POLO FIELD	ENHANCEMENT OF EXISTING PLAYGROUND	BARTON CREEK WATER ACCESS	SOUTH SIDE NEW PLAY AREAS
RESTORATION OF BARTON	TREE CANOPY	PLAYGROUND NEAR THE LAND BRIDGE	NEW PICNIC AREA WITH CONCESSION	WELCOME PLAZA
CREEK BANKS	ENHANCEMENT			ZILKER HILLSIDE THEATER
		NATURE PLAY	SPORTS AREA	INTERPRETIVE STORYLINE
		ADDITIONAL RESTROOMS	LAND BRIDGE	

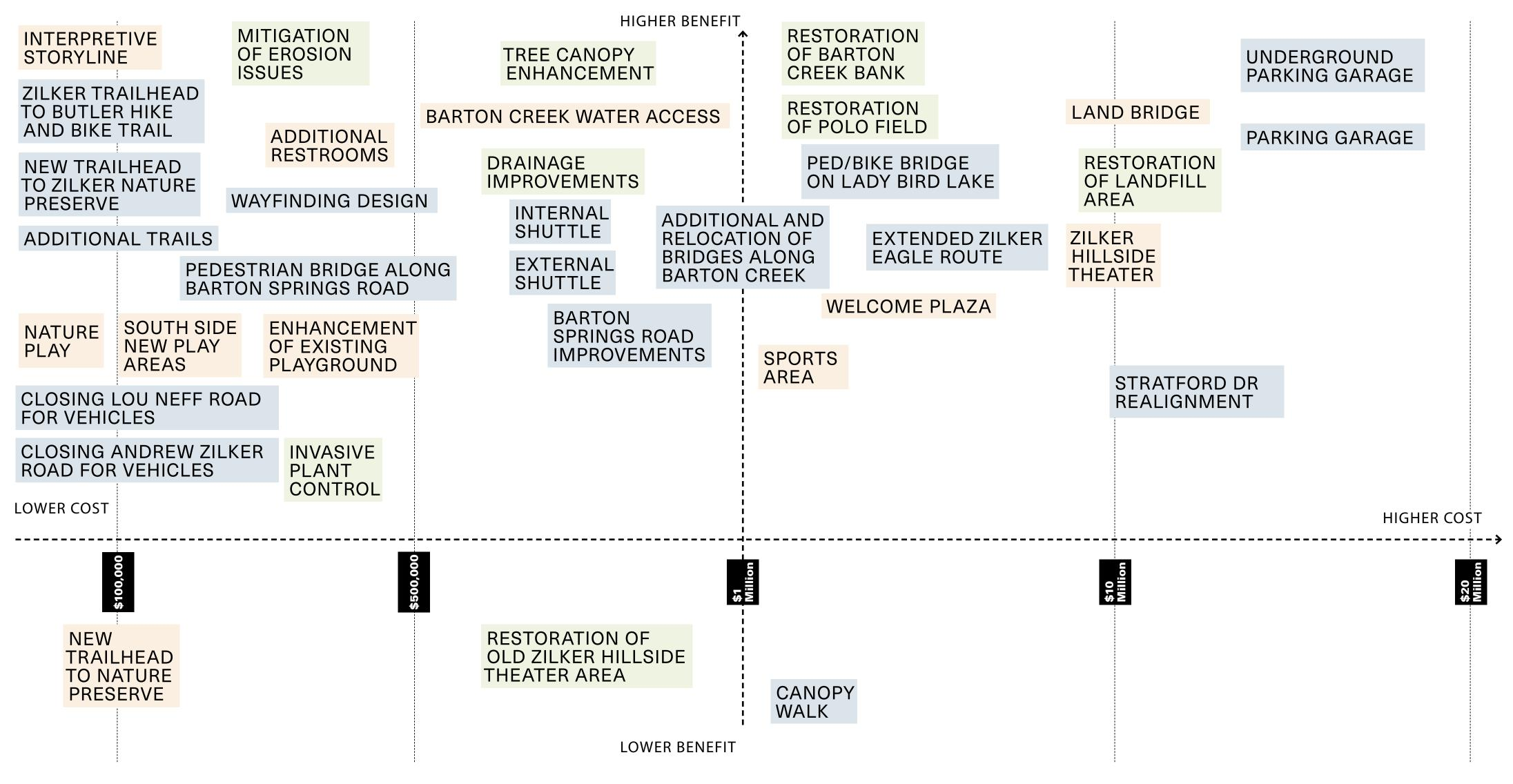
ESSIBILITY



Mobility Committee | 22

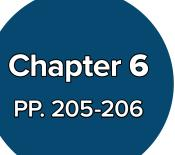
IMPLEMENTATION COST AND BENEFIT RELATION

HIGHER BENEFIT / LOWER COST



LOWER BENEFIT / LOWER COST

HIGHER BENEFIT / HIGHER COST



IMPLEMENTATION PROJECT TIMELINE

YEAR 1-3

NEAR TERM

Restoration of Barton Creek Banks Barton Springs Road Improvements for Vehicles Ga External Shuttle Barton Creek Water Access Restoration of Old Zilker Hillside Theater Area Re Additional Restrooms Intervehicles Intervehicles Intervehicles Intervehicles		Departmental Partnerships	Land Bridge	Zil
Restoration of Barton Creek Banks Barton Springs Road Improvements for Vehicles Garage External Shuttle Barton Creek Water Access Restoration of Old Zilker Hillside Theater Area Restoration of Polo Fie Additional Restrooms Additional Restrooms Internal Shuttle Enhancement of existing playground Additional Trails Drainage Improvements Closing Lou Neff Road for Vehicles Enhancement of existing playground Additional Trails Wayfinding Design South side new playgrounds Nature Play Vehicles	Restoration of Barton Creek			
External Shuttle Barton Creek Water Access Additional Restrooms Internal Shuttle Drainage Improvements Closing Lou Neff Road for Vehicles Wayfinding Design South side new playgrounds Mitigation of erosion issues Nature Play	Damka		-	
Additional Restrooms Internal Shuttle Drainage Improvements Closing Lou Neff Road for Vehicles Wayfinding Design South side new playgrounds Mitigation of erosion issues Nature Play				Restoration of Polo Fig
Drainage Improvements Closing Lou Neff Road for Vehicles Wayfinding Design Mitigation of erosion issues Nature Play Nature Play		Barton Creek Water Access	Hillside Theater Area	
Wayfinding Design Mitigation of erosion issues Zilker Park Umbrella	Drainage Improvements		_	Additional Trails
Mitigation of erosion issues Zilker Park Umbrella		-		
Zilker Park Umbrella		South side new playgrounds		
Organization		Nature Play		
	Organization	Interpretive Storyline		

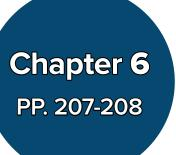
Tree Canopy Enhancement

Invasive Plant Control

MID TERM

LONG TERM

Parking Garage(s)	New Trailhead to Nature Preserve
Restoration of Landfill Area	Ped/Bike Bridge on Lady
Additional and relocation of Bridges along Barton Creek	Bird Lake Welcome Plaza
Zilker trailhead to Butler Hike and Bike Trail	Extended Zilker Eagle Route



_ _ _ _ _ _ _ _ _



CONCLUSION AND NEXT STEPS IMPACT OF THE VISION PLAN

Balancing Competing Interests	
2 Urbanizing Recreation Within a Historic Context	JAN FEB
Bensuring Equity, Diversity and Inclusivity	
Linking Programming, Funding and Maintenance	• Zilker Metro
Improving Mobility to and Inside the Park	https://www.austin Contact Info
6 Protecting the Ecological Heritage of Zilker	Gregory Montes: ZilkerVision@aust

REVIEW AND ADOPTION

- DESIGN COMMISSION
- URBAN TRANSPORTATION COMMISSION
- ENVIRONMENTAL COMMISSION
- THE BICYCLE ADVISORY COUNCIL
- THE PEDESTRIAN ADVISORY COUNCIL
- PARKS AND RECREATION BOARD
- MOBILITY COMMITTEE
- PUBLIC HEALTH COMMITTEE
- CITY COUNCIL

MARCH

APRIL

MAY

JUNE

THANK YOU

politan Park Vision Plan Website

texas.gov/ZilkerVision

rmation

ntexas.gov



DESIGNWORKSHOP





