## Parks and Recreation Board May 22, 2023

# ZILIKER METROPOLITAN $\mathbb{P}$ VISION PLAN





## DESIGNWORKSHOP



## **ZILKER PARK**

Notley/Monitor Poll: Austinites can't agree on greatest park challenges or solutions

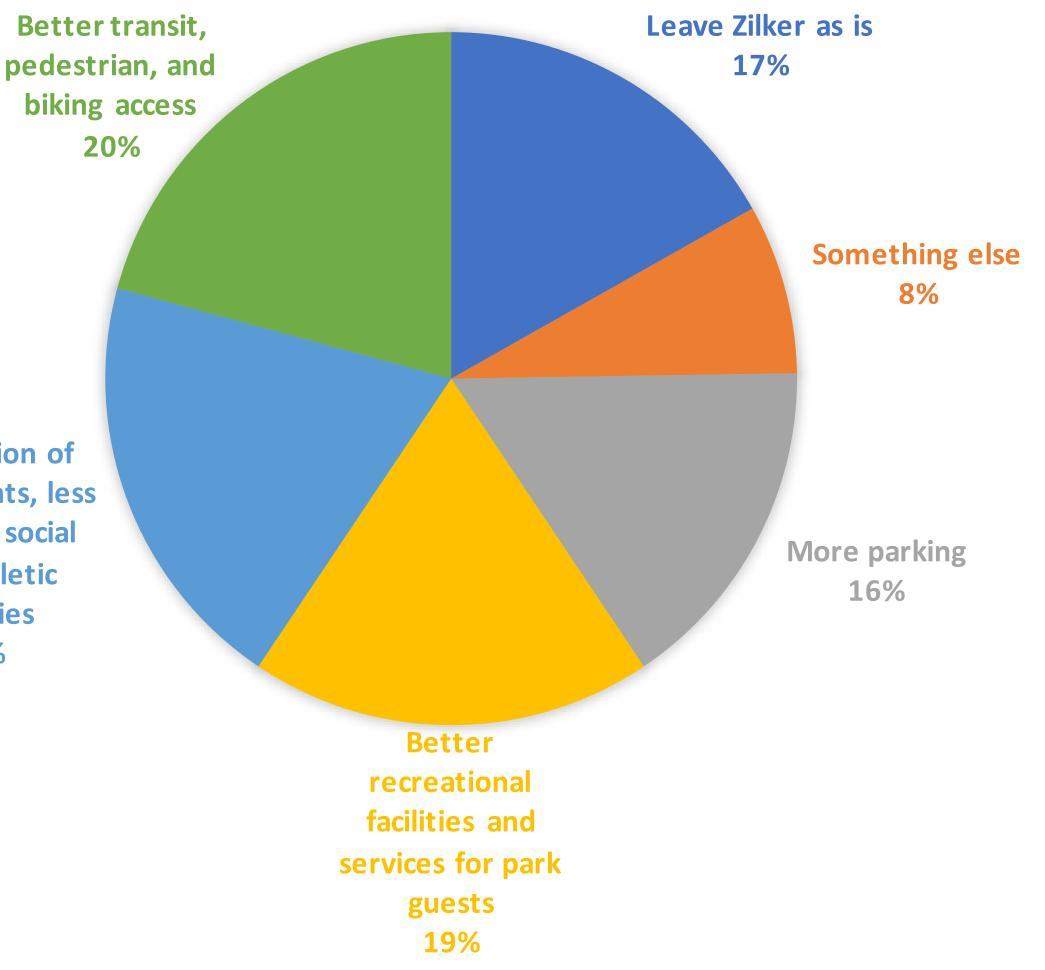
WEDNESDAY, FEBRUARY 15, 2023 BY NINA HERNANDEZ

Austin residents regularly use city parks but are divided over how they should be maintained, according to a January/February poll of 429 voters commissioned by Notley and conducted by national pollster Change Research for the Austin Monitor.

The poll comes as Austin leaders continue to focus on parks and open space and projects like the Texas Capitol Complex and the Waterloo Greenway, and as the city considers its role in the Interstate 35 Capital Express project. The city is working with the Texas Department of Transportation to incorporate open and park space into the designs for the section that will run through Austin.

Zilker Park is undergoing a planning process called the Zilker Metropolitan Park Vision Plan. What do you think is the most critical improvement that can be made to Zilker Park?


**Restoration of** native plants, less space for social and athletic activities 20%



Parks and Recreation Board | 2

## **ZILKER PARK: AN AUSTIN TREASURE**







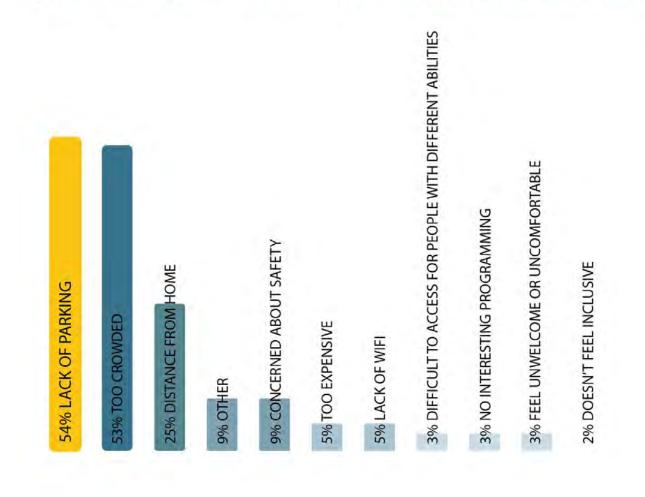


## **CALL TO ACTION**

#### How well are the following facilities or amenities meeting your and your family's needs?

NATURAL AREAS	80%	12%	8%
	MEET NEEDS	DOES NOT MEET NEEDS	NO OPINION
PARKING AREAS	45%	46%	9%
	MEET NEEDS	DOES NOT MEET NEEDS	NO OPINION
PICNIC AREAS	59%	17%	24%
	MEET NEEDS	DOES NOT MEET NEEDS	NO OPINION
SPORT COURTS OR FIELDS	45%	15%	40%
	MEET NEEDS	DOES NOT MEET NEEDS	NO OPINION
TRAILS	79%	13%	7%
	MEET NEEDS	DOES NOT MEET NEEDS	NO OPINION
WATER ACCESS POINTS	34%	22%	44%
FOR PERSONAL WATERCRAFT	MEET NEEDS	DOES NOT MEET NEEDS	NO OPINION
WATERFRONT VIEWING AREAS	60%	22%	18%
	MEET NEEDS	DOES NOT MEET NEEDS	NO OPINION

#### If you DO NOT visit or avoid visiting Zilker Park, why?



#### 54% Lack of Parking



BARTON SPRINGS SPILLWAY ON WEEKENDS







## WHAT IS A VISION PLAN?

## What it is

Outlines the long-term vision, principles, goals, and strategies for the enhancement, management, and operation of Zilker Park

## What it is <u>not</u>

Detailed design or construction plans

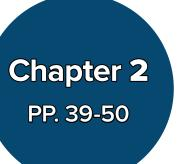
Detailed plans for day to day park management and maintenance

Detailed budgeting for park enhancements



## **GUIDING PRINCIPLES AND GOALS**

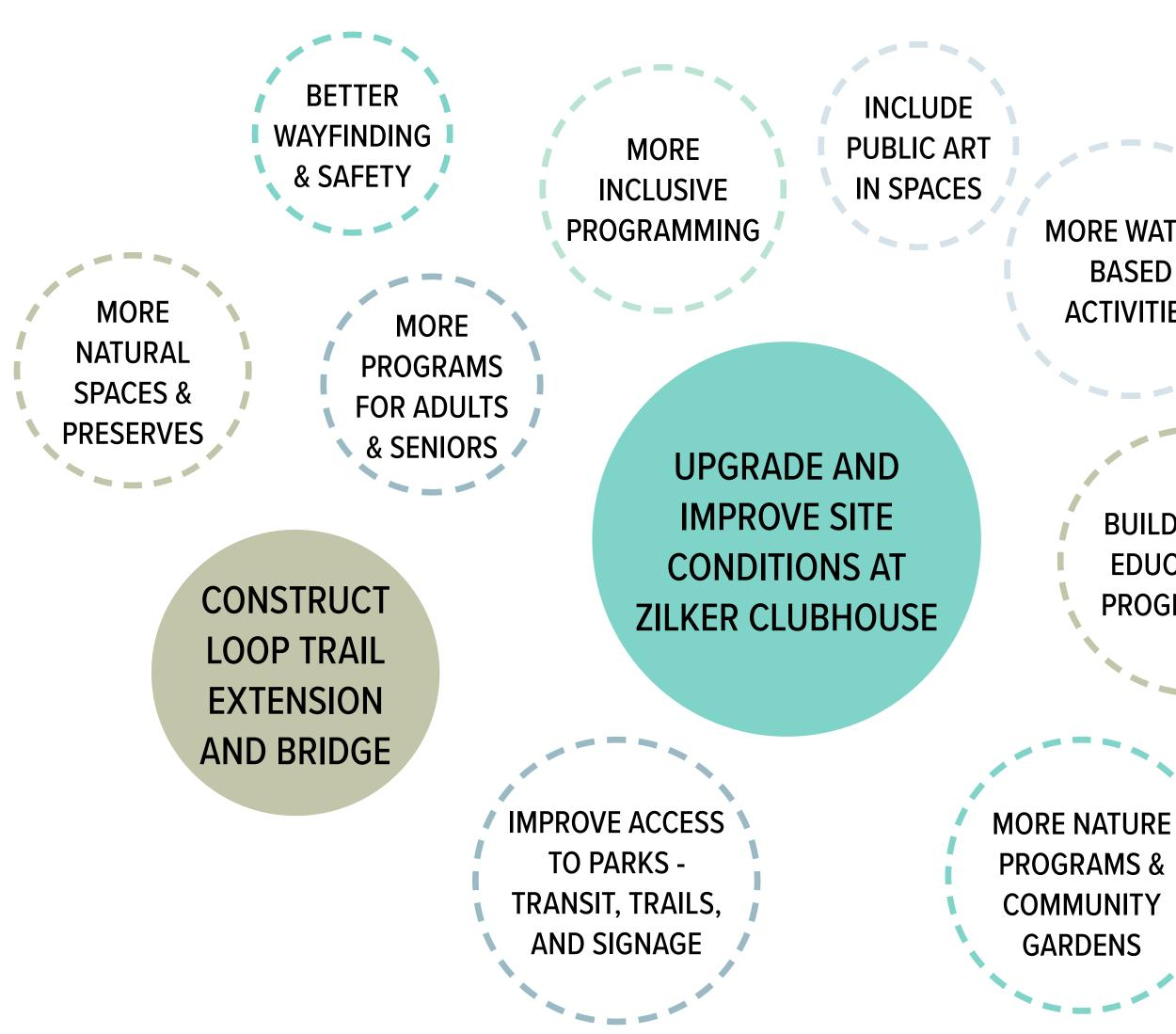








## **ZILKER PARK VISION PLAN AND PARD LONG RANGE PLAN**



**MORE WATER-**BASED **ACTIVITIES** 

**CONTINUE ZILKER** LOOP TRAIL **DEVELOPMENT AND BARTON CREEK CROSSING UPSTREAM FROM POOL** 

SOLID - RECOMMENDATIONS FOR ZILKER

DASHED **RECOMMENDATIONS FOR** 

OVERALL PARK SYSTEM

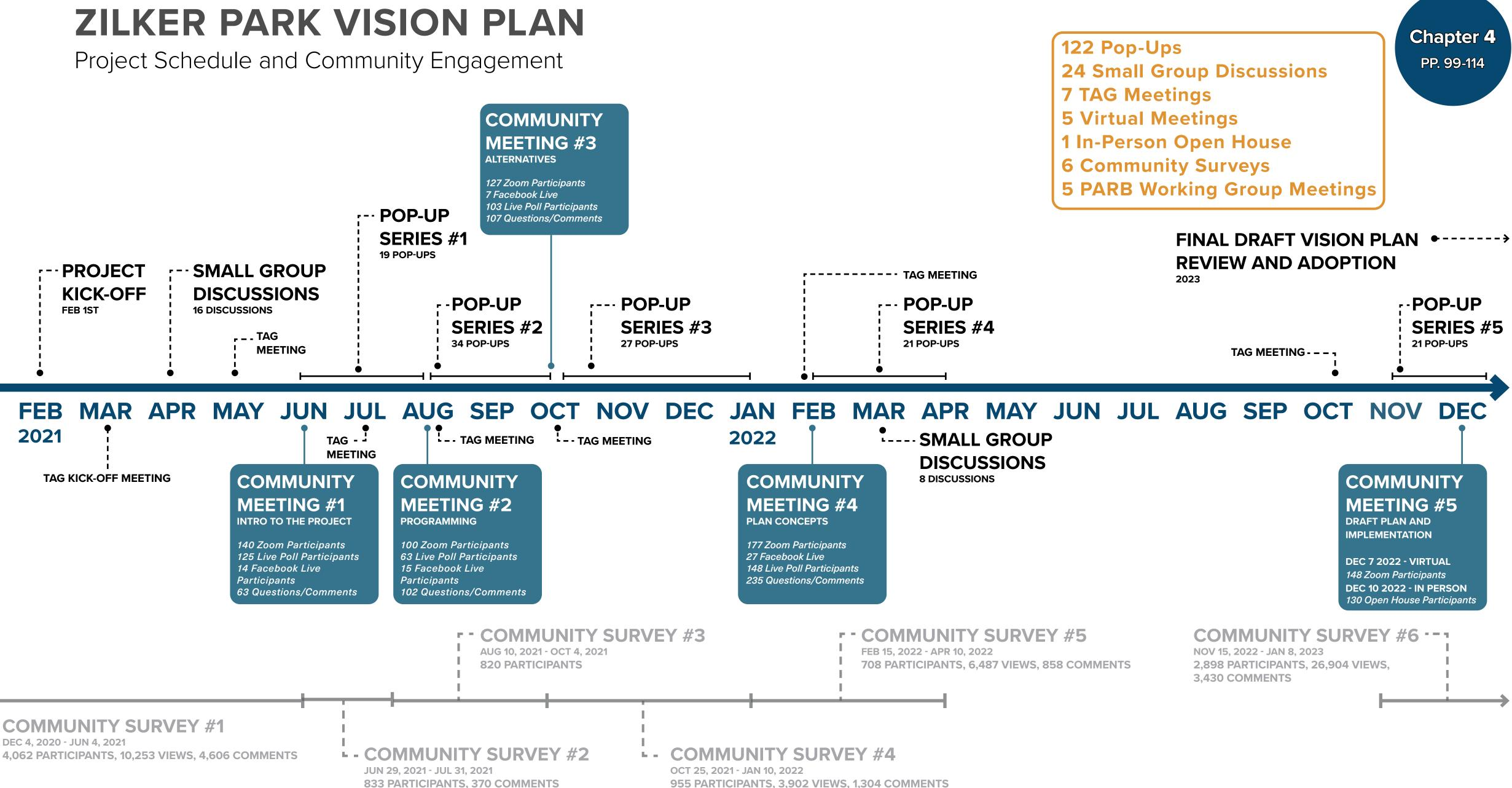
**BUILD IN MORE EDUCATIONAL** PROGRAMMING

MORE MULTI-**PURPOSE & NATURE** TRAILS

SAFER, ACCESSIBLE **OFF-LEASH DOG AREAS** 

**FUNCTIONAL** LANDSCAPES THAT ACT AS **FLOOD CONTROL** 

**VISION PLAN** IMPLEMENTATION



Parks and Recreation Board |



## DRAFT ZILKER PARK VISION PL Overall





Accessibility



Equity, Diversity, and Inclusion





NATURE PRESERVE

CBETH Creation Cénter

NATURE

**GIRL SCOUT** 



RESTORED WOODLAND

NATURE AND

NATURAL AREA

RESTORED WOODLAND

ZILKER BOTANICAL GARDEN

DISC GOLF AREA

SUNSHIN CAMP

VIOLET CR TRAILH

WELCOME PLAZA

**GREAT LAWN** 



## **EXTERNAL SHUTTLE CONNECTING TRANSPORTATION HUBS AND EXTERNAL PARKING GARAGES**



Sustainability



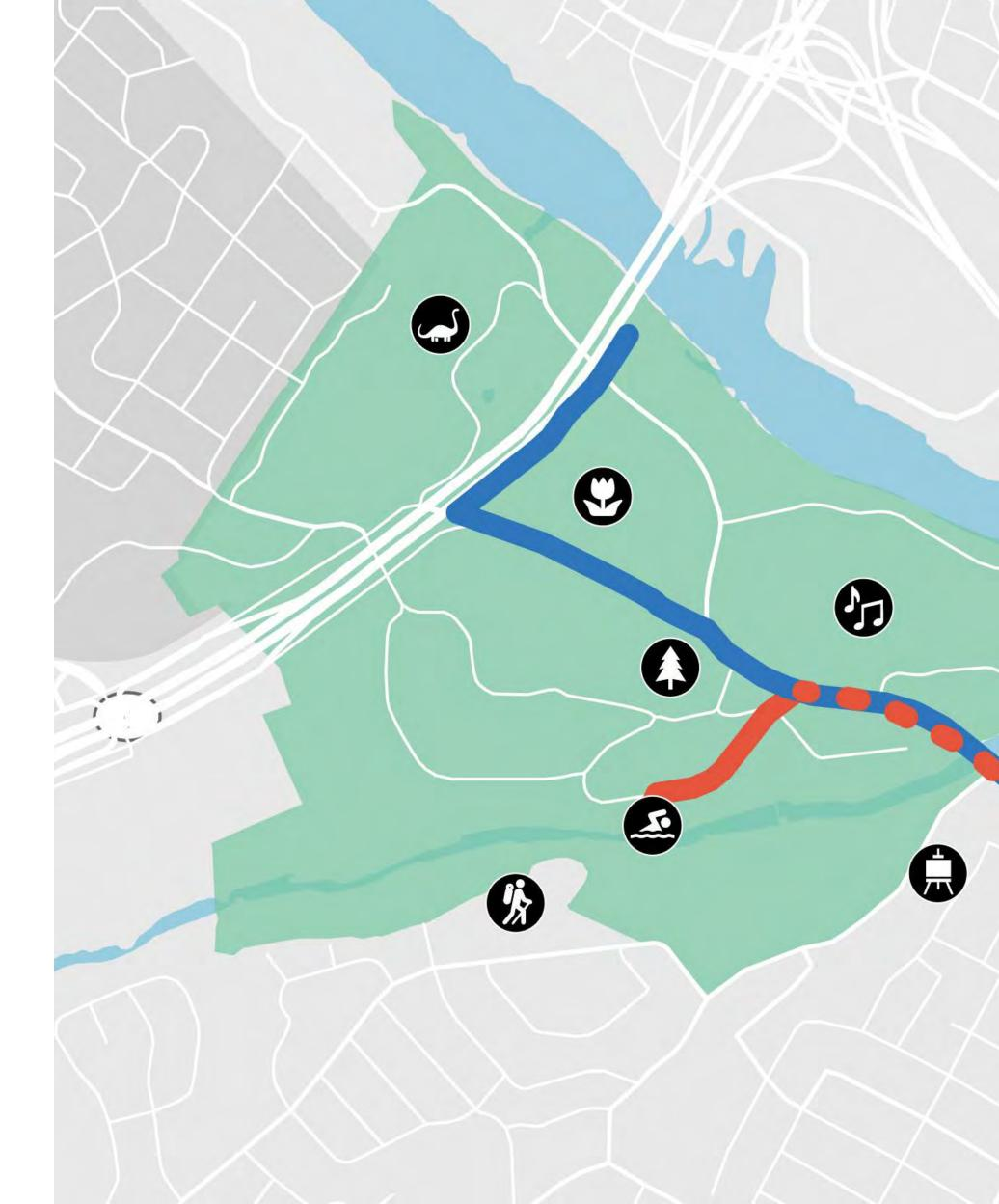
Accessibility



Equity, Diversity, and Inclusion







**E** 

**APK** 

BB



## **ACCESSIBILITY AND MOBILITY VEHICULAR CIRCULATION**





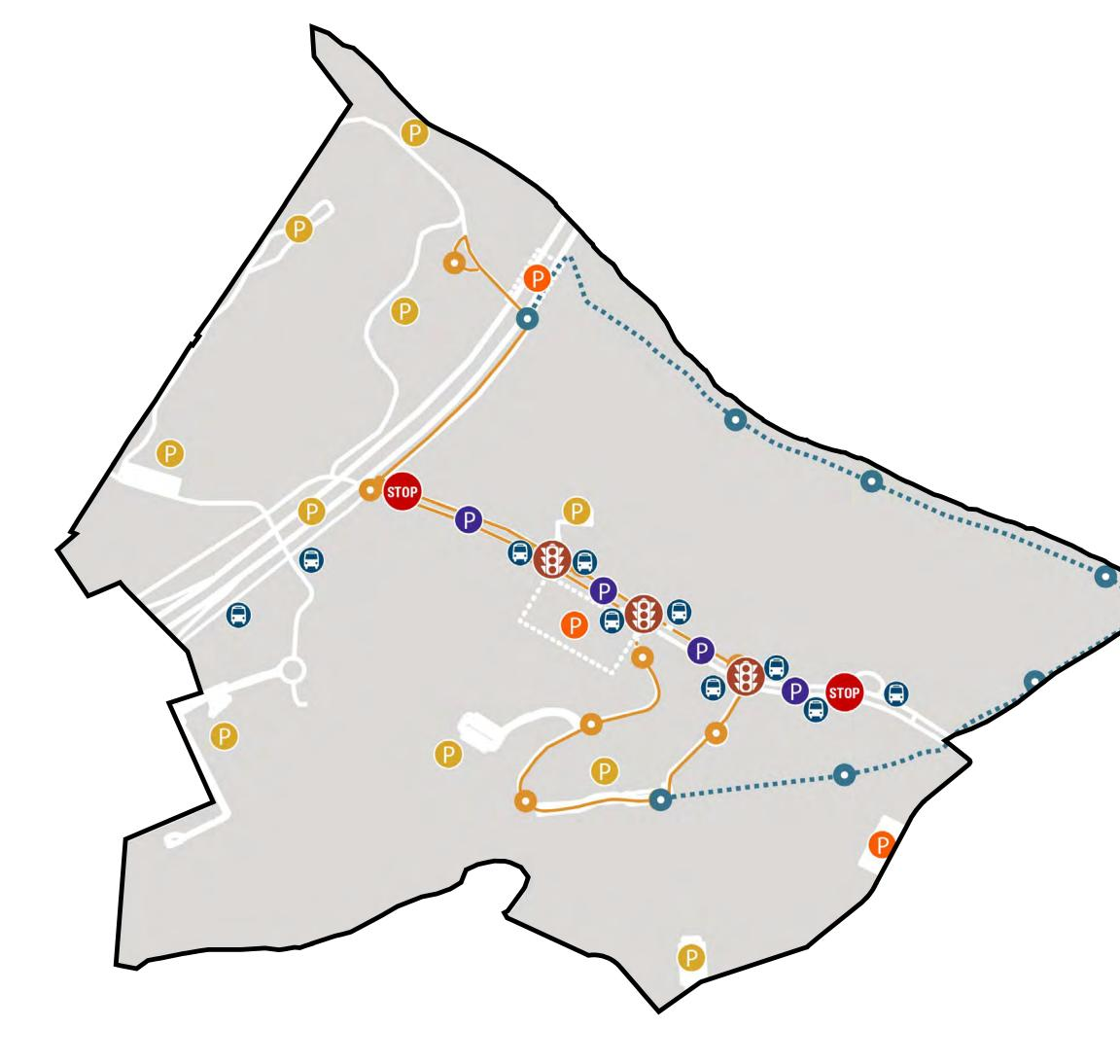
Accessibility

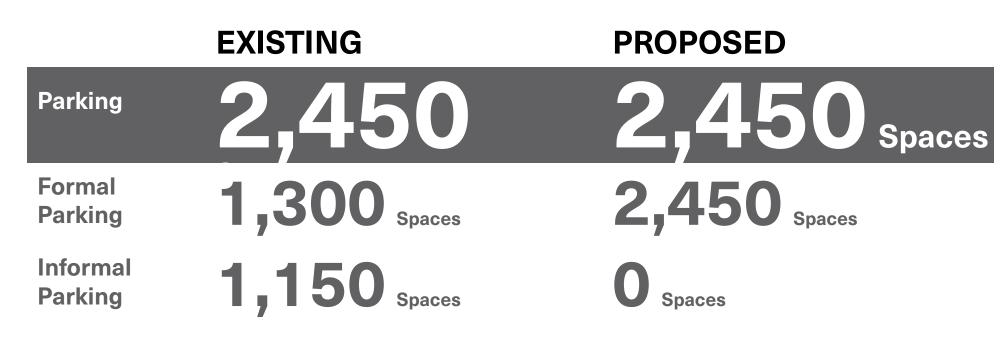


Equity, Diversity, and Inclusion











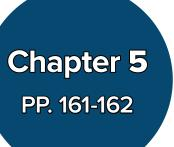


Vehicular Stop Sign

CapMetro Stop

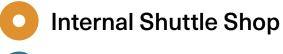


**O** Zilker Eagle Stop









## **ACCESSIBILITY AND MOBILITY PROPOSED BARTON SPRINGS ROAD CONFIGURATION**



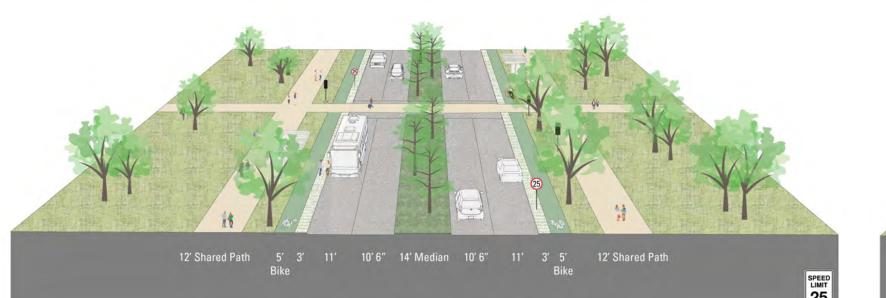
3

Accessibility

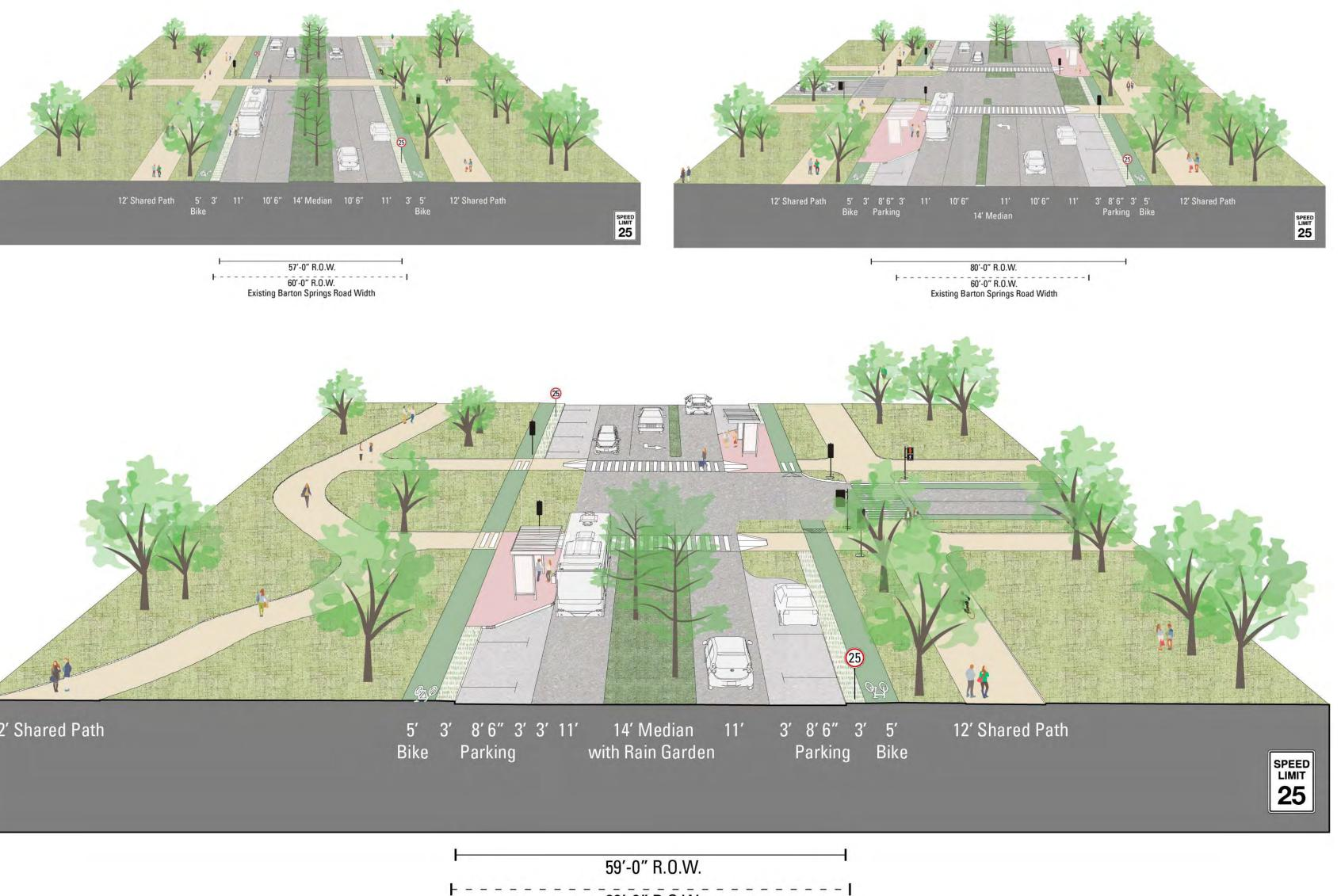








57'-0" R.O.W. Existing Barton Springs Road Width

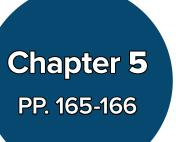


12' Shared Path

60'-0" R.O.W. **Existing Barton Springs Road Width** 

#### WHAT ABOUT CAPACITY?

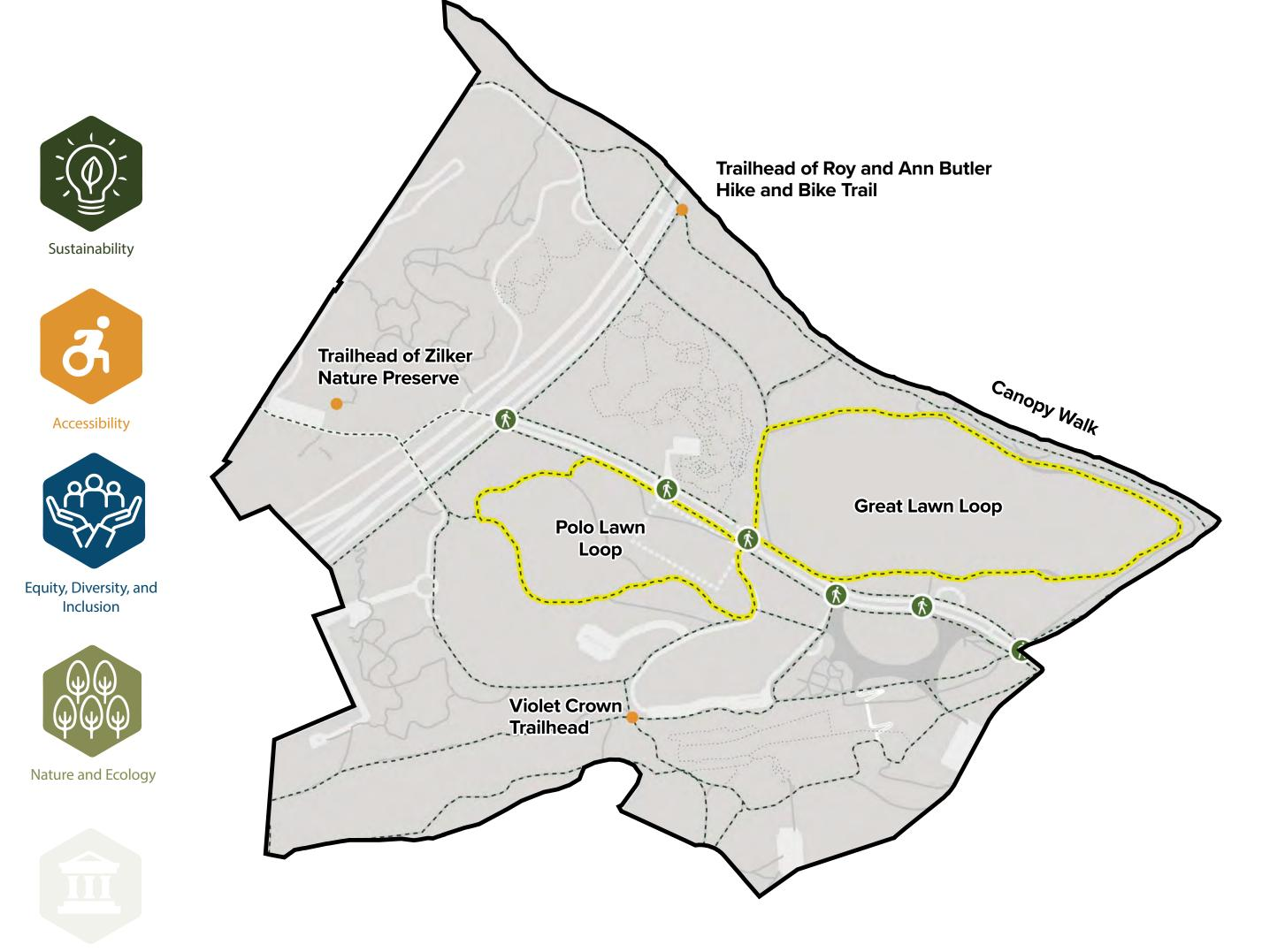
There is often concern about reducing the capacity of a fourlane undivided roadway in half by converting it to a two-lane with a turn lane cross section. Practitioners have found some cases of the fourlane undivided road operating as a de facto two-lane with a turn lane roadway due to turning movements and driver behavior. Therefore, the effective capacity reduction is much less than the theoretical reduction assumed before implementation.



# ource: Road Diet Informational Guide, FHWA Safety Program, US epartment of Transportation Federal Highway Administration. ttps://safety.fhwa.dot.gov/road\_diets/guidance/info\_guide/rdig.p

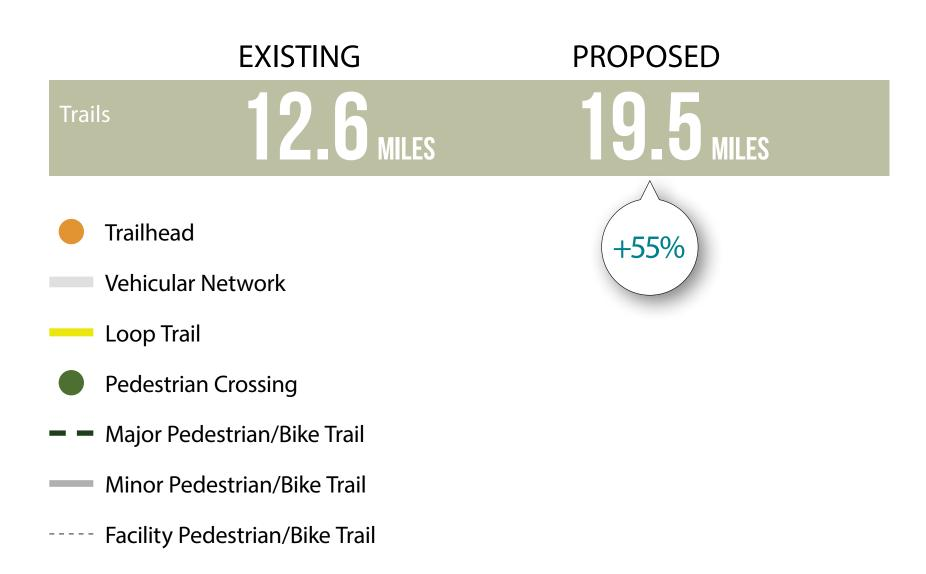
12

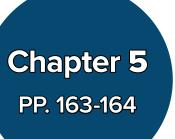
## **ACCESSIBILITY AND MOBILITY PEDESTRIAN AND BIKE CIRCULATION**





**Canopy Walk in Serralves Park.** Source: https://scalemag.online/architecture/the-canopy-walkway-in-serralves-park/





Parks and Recreation Board | 13

## **ECOLOGICAL ENHANCEMENT**











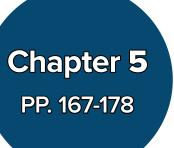


	EXISTING	PROPOSED	
Total Natural Area	<b>166</b> ACRES	<b>256</b> ACRES	<b>+92</b> ACRES
Upland Woodland	<b>96</b> ACRES	<b>114</b> ACRES	+18 ACRES
Riparian Woodland	<b>69.6</b> ACRES	82.6 ACRES	+13 ACRES
Meadow/ Savanna	<b>0.4</b> ACRES	<b>49.3</b> ACRES	+49 ACRES
Canopy Enhancement	-	<b>10</b> ACRES	+10 ACRES
Drainage Enhancement	-	2 ACRES	+2 ACRES
Impervious Cover	<b>49.3</b> ACRES	<b>34.7</b> ACRES	-15.5 ACRES





Canopy Enhancement Drainage Enhancement Parkland with Regular Maintenance





## **ECOLOGICAL ENHANCEMENT** IMPERVIOUS COVER CALCULATION





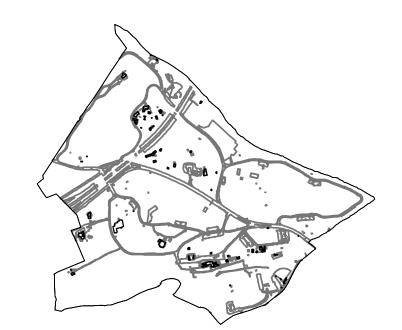
Accessibility

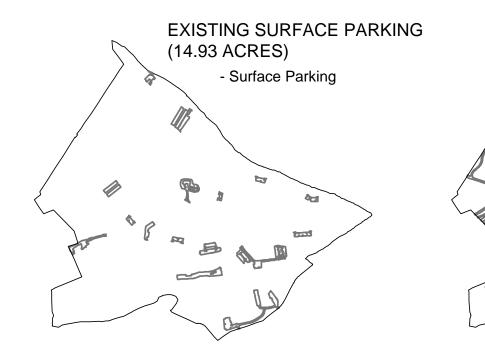


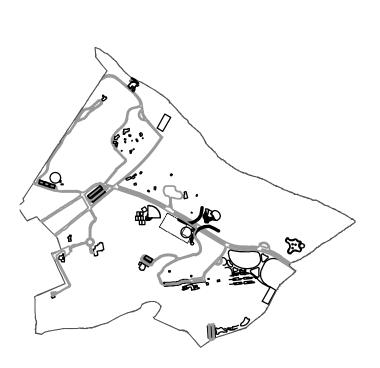
Equity, Diversity, and Inclusion





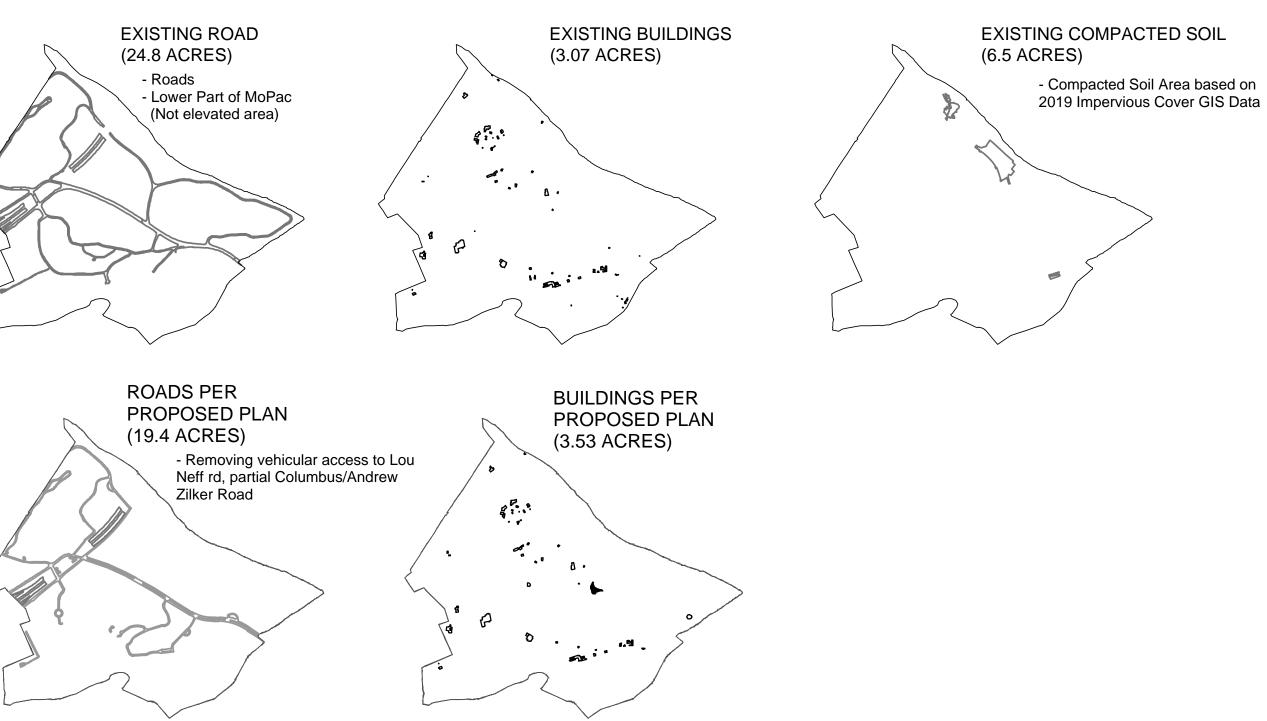








						Underground	
		Surface		Compacted	Parking	Parking	
	Roads	Parking	Buildings	Soil	Garages	Garage	TOTAL
Existing	24.8	14.93	3.07	6.5	0	0	<b>49.3</b>
Final	19.4	6.01	3.53	0	1.64	4.1	34.7







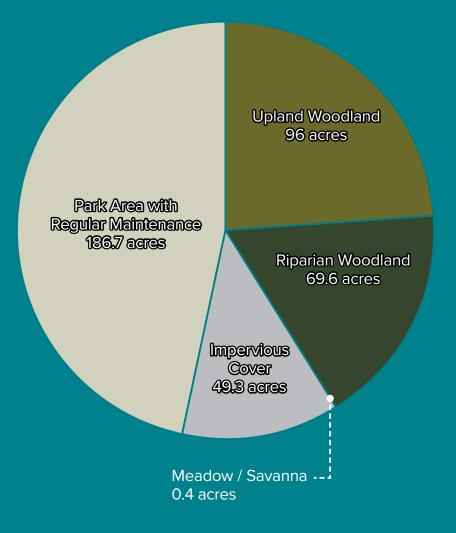






#### **EXISTING CONDITION**

#### LANDCOVER



#### TOTAL CARBON IMPACT BY LANDCOVER

HARDSCAPE	
Impervious Cover	
SOFTSCAPE	
Upland Woodland	
Riparian Woodland	
Meadow / Savanna	
Park Area with Regular Maintenance	

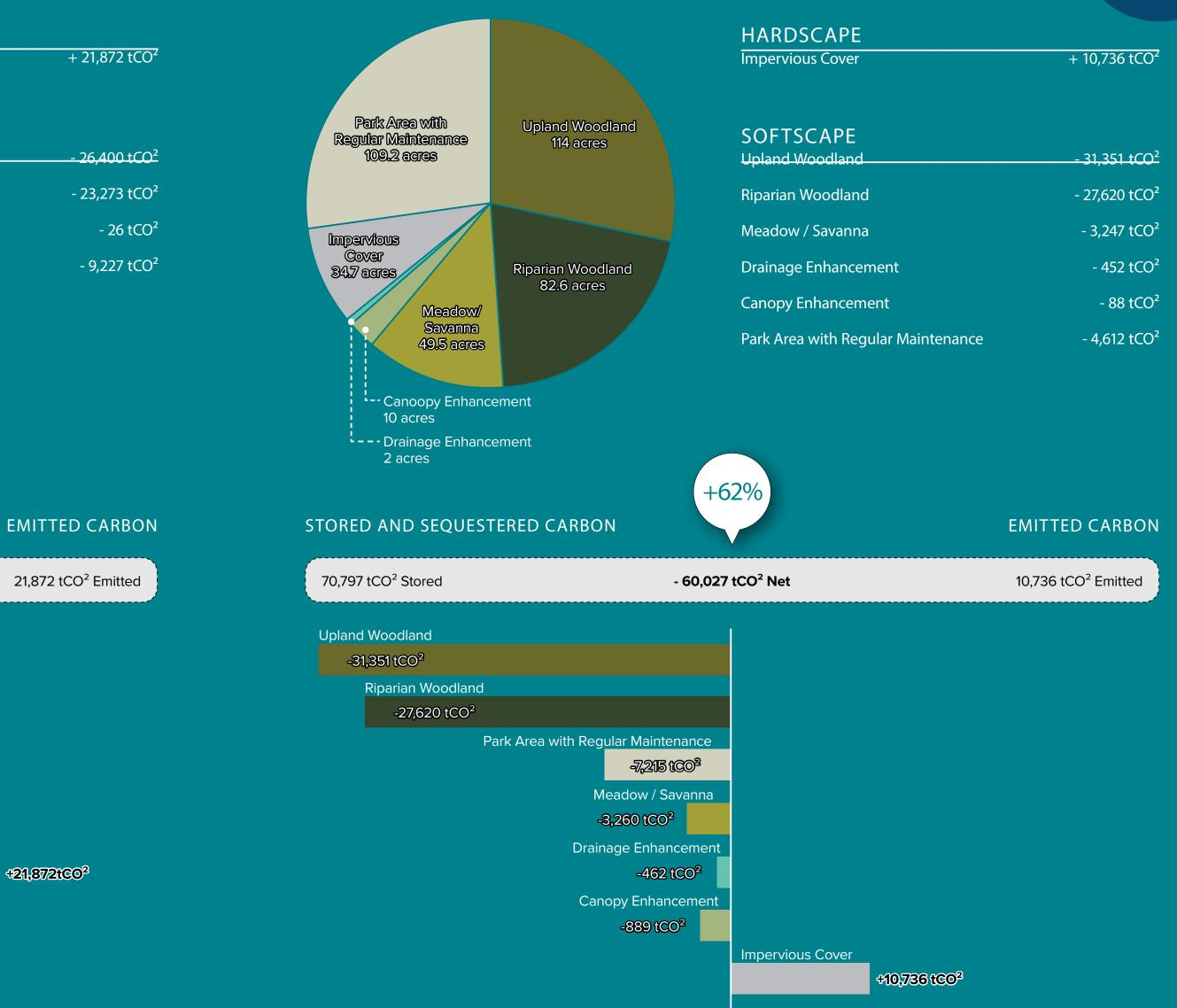
#### STORED AND SEQUESTERED CARBON

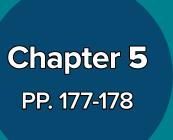
#### 58,926 tCO<sup>2</sup> Stored - 37,053 tCO<sup>2</sup> Net 21,872 tCO<sup>2</sup> Emitted Upland Woodland -26,400 tCO<sup>2</sup> **Riparian Woodland** -23,273 tCO<sup>2</sup> Park Area with Regular Maintenance -9,227 tCO<sup>2</sup> Meadow / Savanna -26 tCO<sup>2</sup> Impervious Cover +21,872tCO<sup>2</sup>

#### PROPOSED CONDITION

#### LANDCOVER

#### TOTAL CARBON IMPACT BY LANDCOVER







Sustainability



Accessibility



Equity, Diversity, and Inclusion





PEDESTRIAN ··· UNDERPASS

ARATEDRO -

ZILKER CLUB HOL

# NATURE PRESERVE

RESTORED WOODLAND

LADY BIRD LAKE

**USTIN NATURE AND** SCIENCE CENTER

ROWING DOCK

MAINTENANCE AREA OR DEPOT FOR ZILKER EAGLE **3** TRAILHEAD OF ROY AND ANN 3 R BUTLER HIKE AND BIKE TRAIL

NATURAL AREA

\_\_\_\_

ZILKER = BOTANICAL GARDE

RESTORED WOODLAND





#### **ECOLOGICAL ENHANCEMENT ON LANDFILL AREA**






Accessibility



Equity, Diversity, and Inclusion

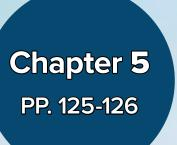








14







3

Accessibility



Equity, Diversity, and Inclusion





TRAILHEAD OF ZILKER NATURE PRESERVE TRAIL

PICNIC AREA

DISC GOLF AREA

PEDESTR Bridge

DISC GOLF AREA

MAINTENANCE FACILITY

## NATURAL AREA

<u>:@:</u> 000

# ZILKER BOTANICAL GARDEN

RESTORED WOODLAND <u>:@</u>:

CONCESSION

DISC GOLF Warm-UP Area

ULDREN'S PLAY BASEBALL **SPORTS** FIELD VOLLEYBALI AR

NFO CENTE

ENTRANCE TO PARKING GARAGE

Ĭ.

ZILKER

HILLSIDE

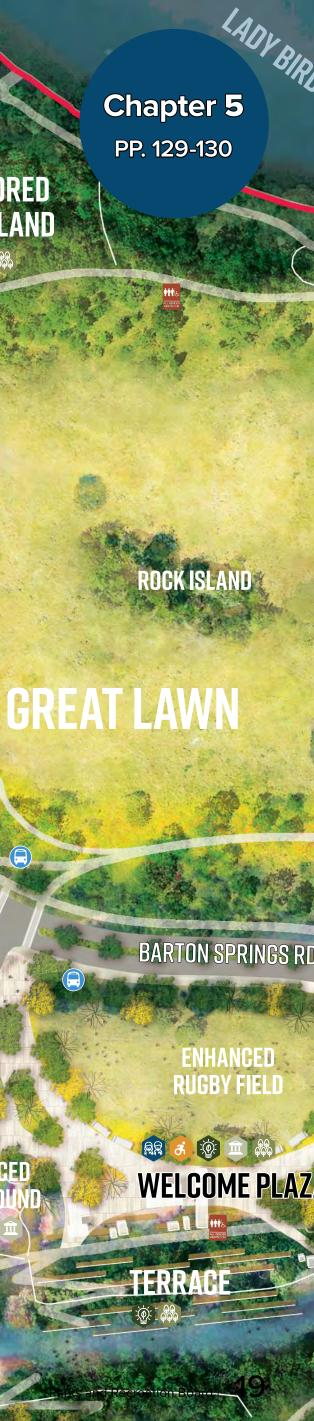
THEATER

MOON TOW

NEW ENTRY ROAD TO SUNSHINE CAMP

ROCK GARDEN

SUNSHINE CAMP







Accessibility



Equity, Diversity, and Inclusion











Sustainability



Accessibility



Equity, Diversity, and Inclusion





RESTORED WOODLAND

ZILKER HILLSIDE THEATER R 3 🕸 🏛

MOON TOWER

TERRACE

**BARTON SPRINGS SPILLWAY** 

**GREAT LAWN** 

BARTON SPRINGS RD

**ROCK ISL** 

ENHÂNCED RUGBY FIELD

RELOCATED

ZILKER PARK BOAT RENTALS

PECAN GROVE PICNIC AREA

MAINTENANCE AREA OR DEPOT For zilker eagle



# LADY BIRD LAKE

- CONCESSION

U

UCATED KER PENI LOU NEFF POINT



3

Accessibility



Equity, Diversity, and Inclusion







# 

Sustainability



Accessibility



Equity, Diversity, and Inclusion





POLO FIELD

DISC GOLF AREA

ANDREW ZILKER RD

NEW ENTRY ROAD TO SUNSHINE CAMP

VIOLET CROWN

SOUTH PICNIC AREA



## BARTON SPRINGS SPILLWAY



3

Accessibility



Equity, Diversity, and Inclusion









3

Accessibility



Equity, Diversity, and Inclusion





MCBETH RECREATION CENTER

SCOUT

CABIN

**GIRL SCOUT** GABIN

BARTON CREEK

CONCESSION - -

DISC GOLF AREA

SUNSHIN

CAMP

DISC GOLF Warm-up Area

**CHILDREN'S** VOLLEYI COUR

ON SPRIN

PLAYG

MOON TOWER

MAINTENANCE

DISC GOLF AREA

NEW ENTRY ROAD TO SUNSHINE CAMP

VIOLET CROWN TRAILHEAD

CROWN TRAIL

SOUTH **PICNIC ARE** 

COLUMBUS DI

NATURE TRAILS



## CHILDREN'S PLAY AT SPORTS AREA



3

Accessibility



Equity, Diversity, and Inclusion







## **IMPLEMENTATION** PROJECTS

## ADMINISTRATION

ZILKER PARK UMBRELLA ORGANIZATION	STRATFORD DR REALIGNMENT	BRIDGE #1 ALONG BARTON CREEK (TOOMEY ROAD)	CLOSING ANDREW ZILKER ROAD FOR VEHICLES	
ERSE VENDORS AND DEPARTMENTAL		BRIDGE #2 ALONG BARTON CREEK (WELCOME CENTER)	PED/BIKE BRIDGE ON LBL	
PARTNERSHIPS			EXTENDED ZILKER EAGLE	
	WAYFINDING DESIGN	BRIDGE #3 ALONG BARTON	ROUTE	
		SPRINGS POOL)	PARKING GARAGE(S)	
		CLOSING LOU NEFF ROAD	NEW TRAILHEAD TO	
ECOLOGICAL ENHANCEMENT		TO VEHICLES	NATURE PRESERVE	
		INTERNAL SHUTTLE	BARTON SPRINGS ROAD	
RESTORATION OF LANDFILL	UNDERGROUND PARKING	ADDITIONAL TRAILS	IMPROVEMENTS	
AREA GARAGE			EXTERNAL SHUTTLE	
	ORGANIZATION DEPARTMENTAL PARTNERSHIPS	ORGANIZATION REALIGNMENT   DEPARTMENTAL PARTNERSHIPS ZILKER TRAILHEAD   WAYFINDING DESIGN WAYFINDING DESIGN   CANOPY WALK CANOPY WALK   NCEMENT REMOVAL OF SURFACE PARKING   RESTORATION OF LANDFILL UNDERGROUND PARKING	DEPARTMENTAL PARTMENTAL PARTMERSHIPS       REALIGNMENT       CREEK (TOOMEY ROAD)         DEPARTMENTAL PARTMERSHIPS       ZILKER TRAILHEAD       BRIDGE #2 ALONG BARTON CREEK (WELCOME CENTER)         WAYFINDING DESIGN       BRIDGE #3 ALONG BARTON CREEK (WEST OF BARTON SPRINGS POOL)         CANOPY WALK       CLOSING LOU NEFF ROAD TO VEHICLES         NCEMENT       UNDERGROUND PARKING       ADDITIONAL TRAILS	

**RESTORATION OF OLD** MITIGATION OF EROSION ZILKER HILLSIDE AREA ISSUES ENHAN INVASIVE PLANT CONTROL **RESTORATION OF POLO** EXISTIN FIELD PLAYGR **RESTORATION OF BARTON** TREE CANOPY LAND B **CREEK BANKS ENHANCEMENT** 

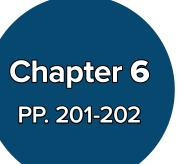
NATURE

ADDITIC

## ACCESSIBILITY

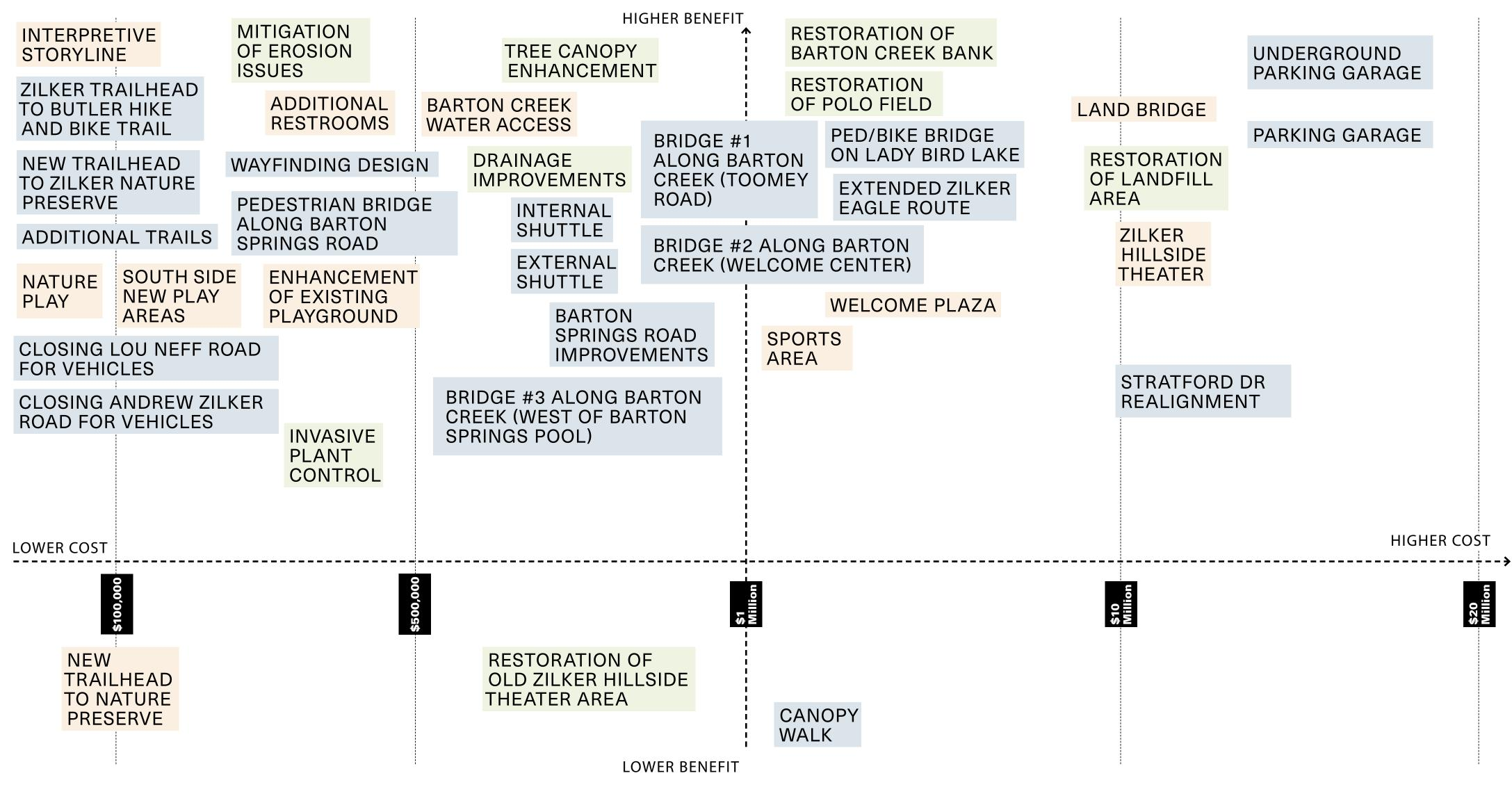
## FACILITY/PROGRAM

ICEMENT OF NG PLAYGROUND	BARTON CREEK WATER ACCESS	SOUTH SIDE NEW PLAY AREAS
ROUND NEAR THE BRIDGE	NEW PICNIC AREA WITH CONCESSION	WELCOME PLAZA
		ZILKER HILLSIDE THEATER
EPLAY	SPORTS AREA	INTERPRETIVE STORYLINE
ONAL RESTROOMS	LAND BRIDGE	



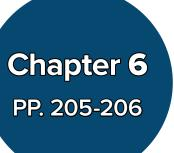
## IMPLEMENTATION **COST AND BENEFIT RELATION**

#### HIGHER BENEFIT / LOWER COST



LOWER BENEFIT / LOWER COST

#### HIGHER BENEFIT / HIGHER COST



## **IMPLEMENTATION PROJECT TIMELINE**

YEA	R 1-3	NEAR	TERM	MID	TERM	LONG	G TERM			
ESTABLISHING PARTNERSHIPS	DEPARTMENTAL PARTNERSHIPS	LAND BRIDGE	ZILKER HILLSIDE THEATER	PARKING GARAGE(S)	NEW TRAILHEAD TO NATURE	SPORTS AREA	CANOPY WALK			
RESTORATION OF BARTON CREEK BANKS	BARTON SPRINGS ROAD IMPROVEMENTS	CLOSING ANDREW ZILKER ROAD FOR VEHICLES	UNDERGROUND PARKING GARAGE	RESTORATION OF LANDFILL AREA	PRESERVE PED/BIKE BRIDGE ON LADY	BRIDGE #3 ALONG BARTON CREEK (WEST	STRATFORD DR REALIGNMENT			
EXTERNAL SHUTTLE	BARTON CREEK WATER ACCESS	RESTORATION OF OLD ZILKER	RESTORATION OF POLO FIELD	ZILKER TRAILHEAD TO	BIRD LAKE	OF BARTON SPRINGS POOL)				
ADDITIONAL RESTROOMS	INTERNAL SHUTTLE	HILLSIDE THEATER AREA	ADDITIONAL TRAILS	BUTLER HIKE AND BIKE TRAIL	PLAZA EXTENDED					
DRAINAGE IMPROVEMENTS	CLOSING LOU NEFF ROAD FOR	ENHANCEMENT OF EXISTING PLAYGROUND	BRIDGE		ZILKER EAGLE ROUTE					
WAYFINDING DESIGN	VEHICLES SOUTH	BARTON CREEK (TOOMEY	BARTON CREEK #2 ALONG	(TOOMEY	BARTON CREEK (TOOMEY	BARTON CREEK (TOOMEY	BARTON CREEK (TOOMEY			
MITIGATION OF EROSION ISSUES	SIDE NEW PLAYGROUNDS		NOAD)		(WELCOME CENTER)					
ZILKER PARK	NATURE PLAY									
UMBRELLA ORGANIZATION	INTERPRETIVE STORYLINE									
PEDESTRIAN BRIDGE ALONG BARTON SPRINGS ROAD										
		REMOVAL OF SURFACE PARKING	G				· • •			
TREE CANOPY ENHANCEMENT							· >			
INVASIVE PLANT							· >			

INVASIVE PLANT CONTROL

C	h	6
P	P.	



## CONCLUSION AND NEXT STEPS IMPACT OF THE VISION PLAN

Balancing Competing Interests	
2 Urbanizing Recreation Within a Historic Context	JAN FEB
Bensuring Equity, Diversity and Inclusivity	
Linking Programming, Funding and Maintenance	• Zilker Metrop https://www.austinte
Improving Mobility to and Inside the Park	• Contact Info Gregory Montes:
Protecting the Ecological Heritage of Zilker	ZilkerVision@austintes

#### **REVIEW AND ADOPTION**

- BICYCLE ADVISORY COUNCIL
- PEDESTRIAN ADVISORY COUNCIL
- DESIGN COMMISSION
- URBAN TRANSPORTATION COMMISSION
- ENVIRONMENTAL COMMISSION

- PARKS AND RECREATION BOARD
- MOBILITY COMMITTEE
- PUBLIC HEALTH COMMITTEE
- CITY COUNCIL

MARCH

#### APRIL

MAY

### JUNE

## THANK YOU

## politan Park Vision Plan Website

texas.gov/ZilkerVision

rmation

exas.gov







