


OUR PARKS, OUR FUTURE Long Range plan















A REVIEW OF THE LONG RANGE PLAN

PROJECT BACKGROUND & Schedule

MAJOR PHASES OF WORK

DRAFT PLAN Recommendations overview

TODAY'S ACTIVITIES



OUR PARKS, OUR FUTURE **Project Background & Schedule**



OUR PARKS, OUR FUTURE LONG RANGE PLAN **INITIAL PURPOSE AND GOALS**

ASSESS STATE OF CURRENT PARK SYSTEM

Conduct a thorough assessment of the condition and quality of the current park system to provide a strong data-driven baseline to inform prioritization and track implementation progress over time



VISION FOR AUSTIN'S PARK SYSTEM IN 2028

PARD will reach its centennial in 2028 and the planning process should focus on engaging the community and city staff to define a new vision that is both inspirational and achievable.



GUIDE FUTURE GROWTH AND DEVELOPMENT

As Austin continues to grow and change, the Long Range Plan provide a careful analysis and guidebook for how and where to invest to ensure a stronger park system.



PARK SYSTEM RECOMMENDATIONS & PRIORITIZATION

Include both citywide strategies and planning area priorities to inform the Capital Improvement Plan and development of Park Master Plans.



MEET THE PLANNING TEAM

TEGHNIGAL ADVISORY GROUP (TAG)

CITY OF AUSTIN PARD

PARD STAFF + PUBLIC HEALTH TRANSPORTATION PUBLIC WORKS ECONOMIC DEVELOPMENT WATERSHED PROTECTION REAL ESTATE

PLANNING AND ZONING

SUSTAINABILITY

MARKETING & COMMUNICATIONS

KEY STAKEHOLDERS

PUBLIC / COMMUNITY

PARKS GROUPS & PARD PARTNERS, CITY DEPARTMENTS, TRAVIS COUNTY, AISD, HEALTH ORGS, NEIGHBORHOODS, ETC.

CONSULTANT TEAM

WRT

PROS CONSULTING

ADISA COMMUNICATIONS

GO COLLABORATIVE

STUDIO BALCONES

ETC INSTITUTE

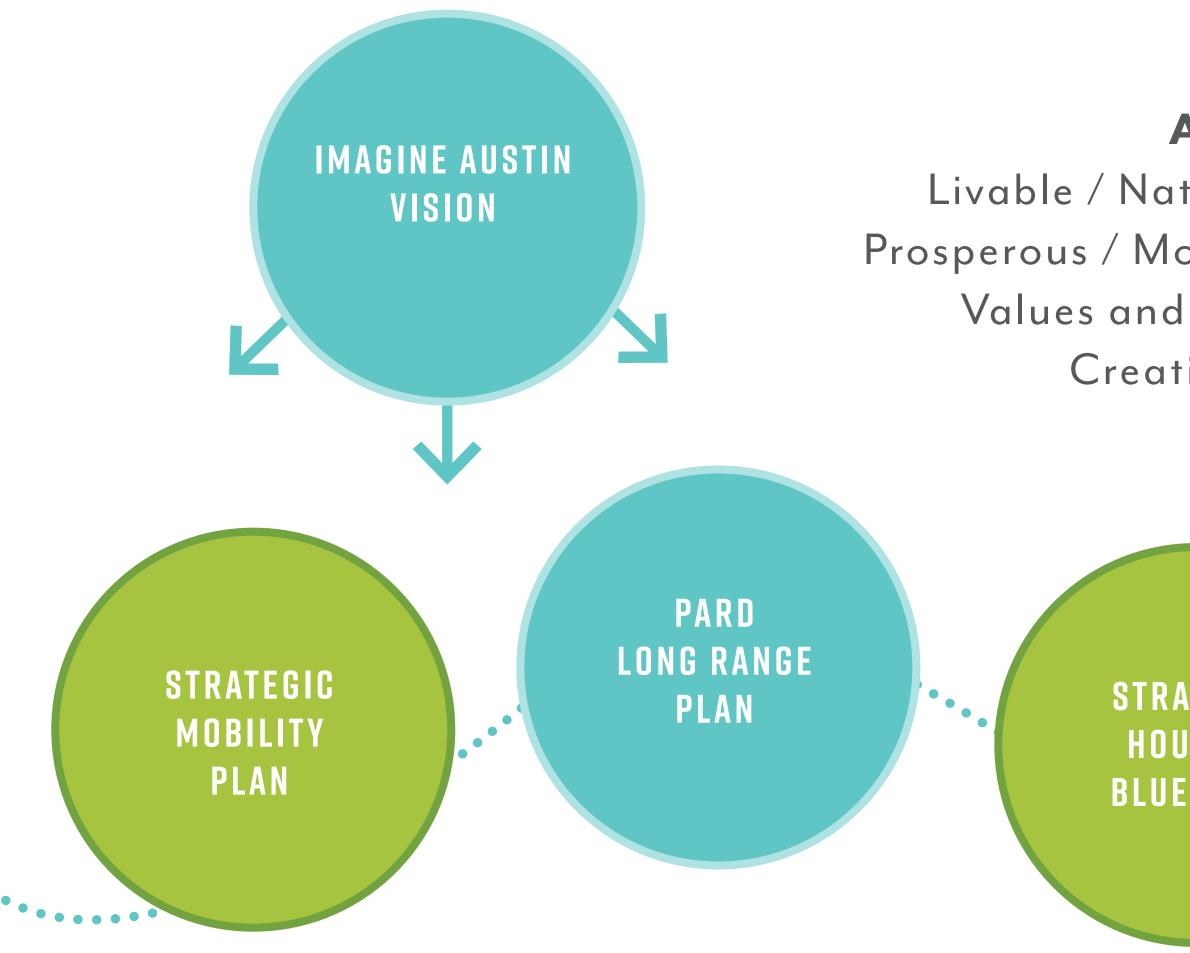
THE TRUST FOR PUBLIC LAND



CEAC

V

RELATIONSHIP TO OTHER CITYWIDE PLANS



Austin is:

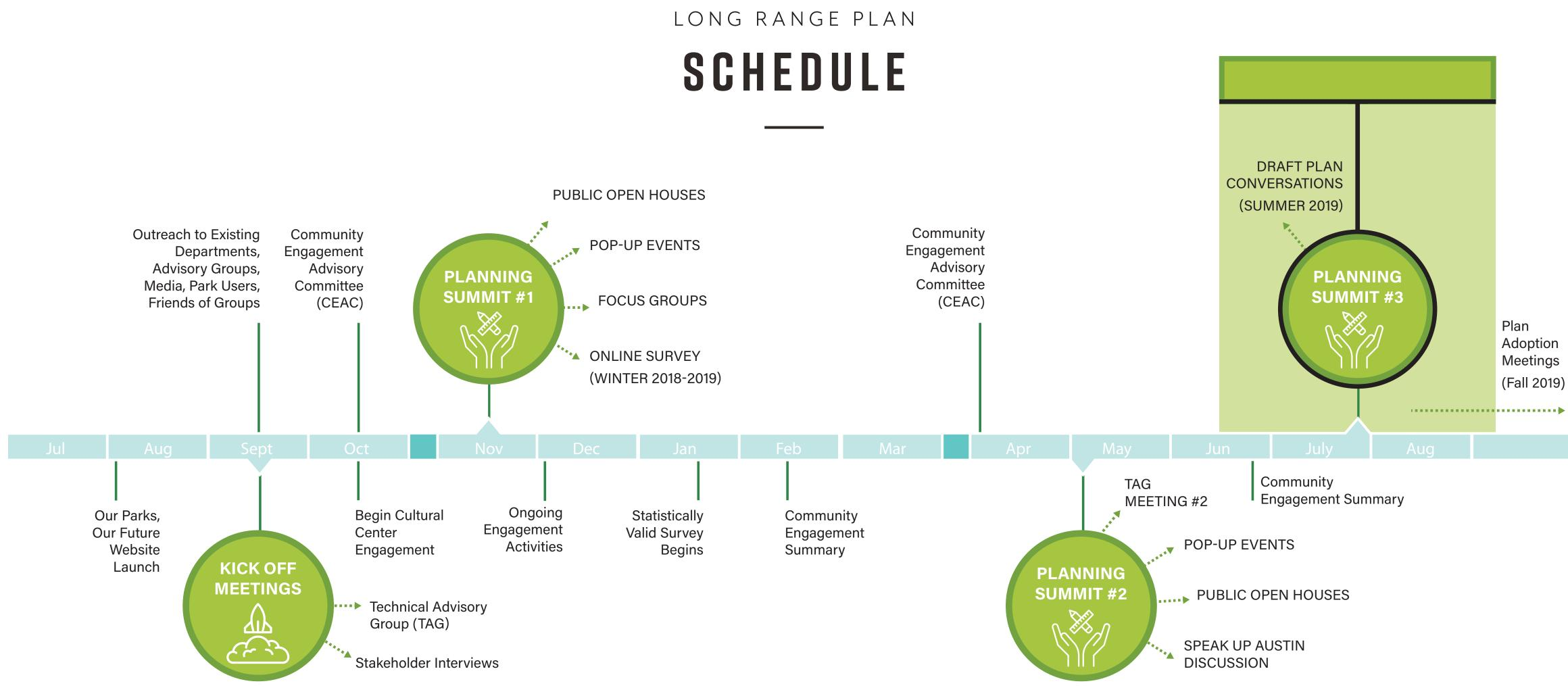
Livable / Natural and Sustainable Prosperous / Mobile and Interconnected Values and Respects its People Creative / Educated

•••••••••

STRATEGIC HOUSING BLUEPRINT INTEGRATED WATER RESOURCE PLAN + OTHER CITYWIDE & AREA PLANS







PHASE 1: PHASE 2: PROJECT LAUNCH ACTIVE COMMUNITY &

STAKEHOLDER ENGAGEMENT

PHASE 3:

PLAN DEVELOPMENT / PRIORITIES





AMPHITHEATERS

SOURCE: AUSTIN PARKS AND RECREATION DEPARTMENT FY18 ANNUAL REPORT AND STRATEGIC PLAN 2017-2021; *FROM AUSTIN AREA POPULATION HISTORIES AND FORECASTS

CULTURAL CENTERS

CENTERS

A LOOK AT THE PARK SYSTEM TODAY

FIELDS



100-YEAR ANNIVERSARY OF PARD (2028)









967**k** POPULATION

IN 2018*

PROJECTED POPULATION IN 2030*

KEY METRICS





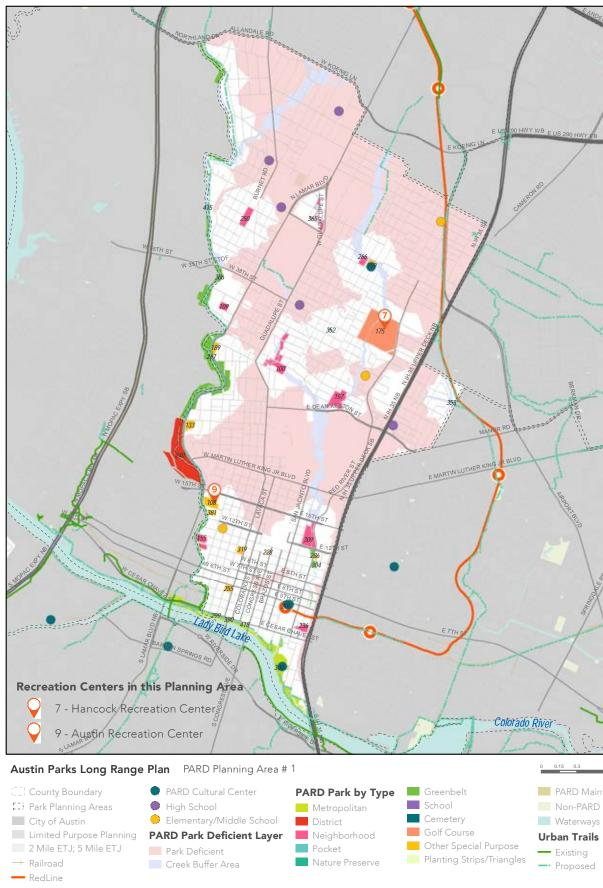


A LOOK AT THE PARK SYSTEM TODAY

19,000 + ACRES CITYWIDE







BY PARD PLANNING AREA



PARD Maintained Park Non-PARD Open Space



OUR PARKS, OUR FUTURE **Major Phases of Work**





Access 🛞 🏵 MARKEN

SURVEYS, WEBSITE & SOCIAL MEDIA 925 STATISTICALLY VALID SURVEY RESPONSES 4,400+ COMMUNITY SURVEY RESPONSES 9,000+ COMMUNITY SURVEY COMMENTS



ENGAGING KIDS THROUGH ART

TEXT "SURVEY" TO (512) 580-8850

VISIT AUSTINFUTUREPARKS.ORG/SURVEY

A Train

REACHING OUT & **ENGAGING THE PUBLIC**

FOCUS GROUPS & INTERVIEWS



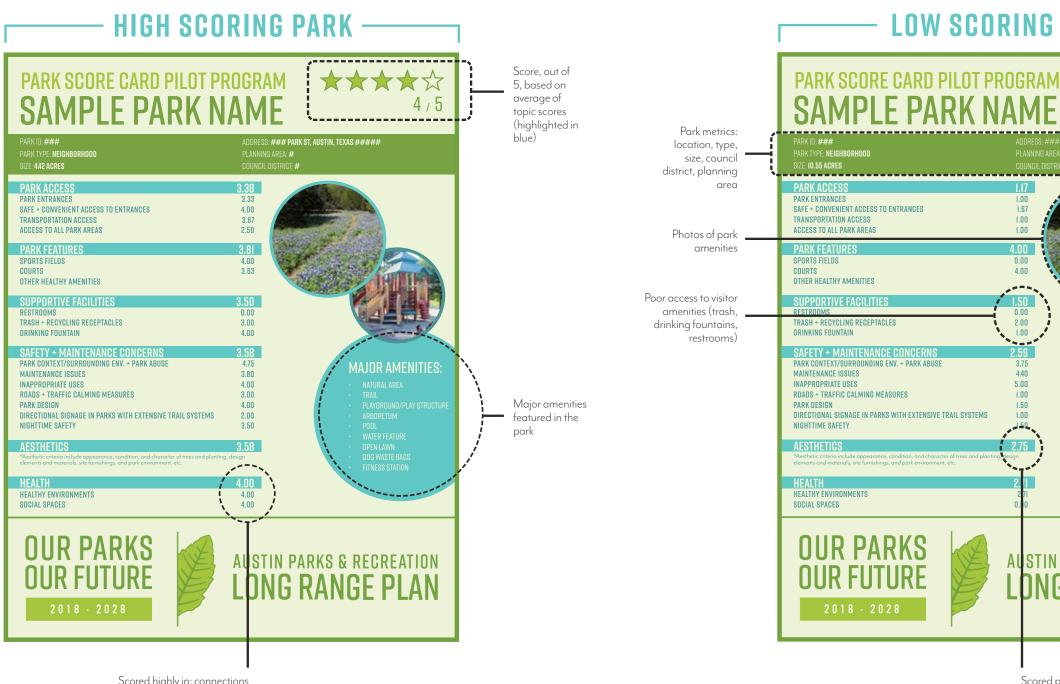




OUR PARKS, OUR FUTURE **CONDITION ASSESSMENT**

WHAT ARE THE PARK SCORE CARDS?

The draft park score cards (below) are a tool we're piloting to assess the city's parks and determine areas where parks are performing well and areas where we need improvement. Criteria for the score cards include topics of park access, key features, supportive facilities, safety & maintenance concerns, aesthetics, and health.



Scored highly in: connections to transportation networks, opportunities for socialization and nature observation, and variety of landscape

HOW WILL THE SCORE CARDS BE USED?

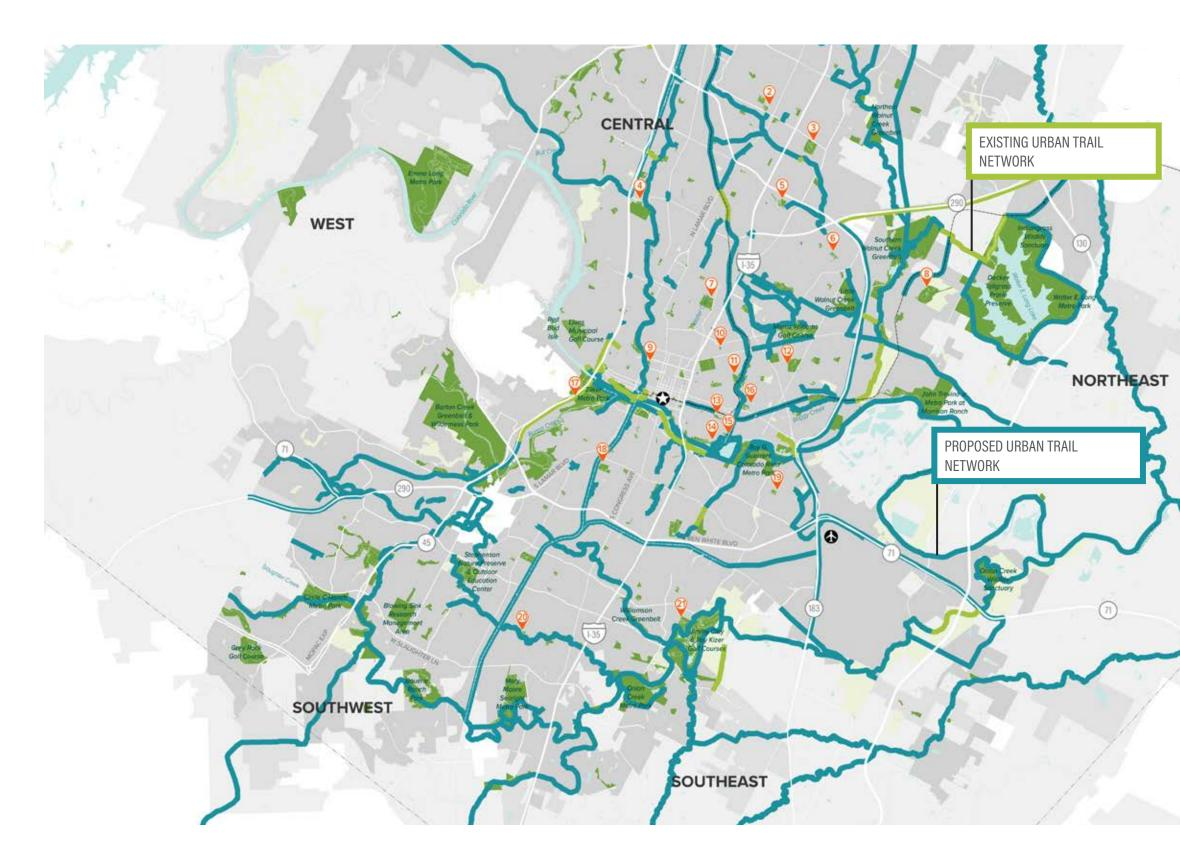
These draft score cards will be both a snapshot and a living database PARD can utilize to make data-driven, priority-based decisions for investment. The score cards will be employed to increase accountability, transparency, and equity in park level of service across the city.

PARK PLANNING AREA SCORE CARD LOW SCORING PARK ***** PLANNING AREA SCORE CARD ***** Score based CARD PILOT PROGRAM on average of 2 / 5 topic scores (highlighted in blue) ·-----ADV ID. ### ADDV CTDEET AIICTIN TEVAC ##### Example scores of parks within the planning area Key stats / (high, mid, & low metrics about the \$58,474 scoring) $\star \div \div \div \div \star \star \star \star \star \star \div \star \div \div \div \div$ MEDIAN HOUSEI INCOME (2017) planning area **KEY TAKEAWAYS 15.8**% RESIDENTS LIVING IN Poverty (2017) ACCESS ISSUES MAJOR AMENITIES -----**VERAGE PARK SCORES:** Planning area Average location key map park scores (taken from individual park assessments) **OUR PARKS AUSTIN PARKS & RECREATION** AUSTIN PARKS & RECREATION **OUR FUTURE** LONG RANGE PLAN LONG RANGE PLAN

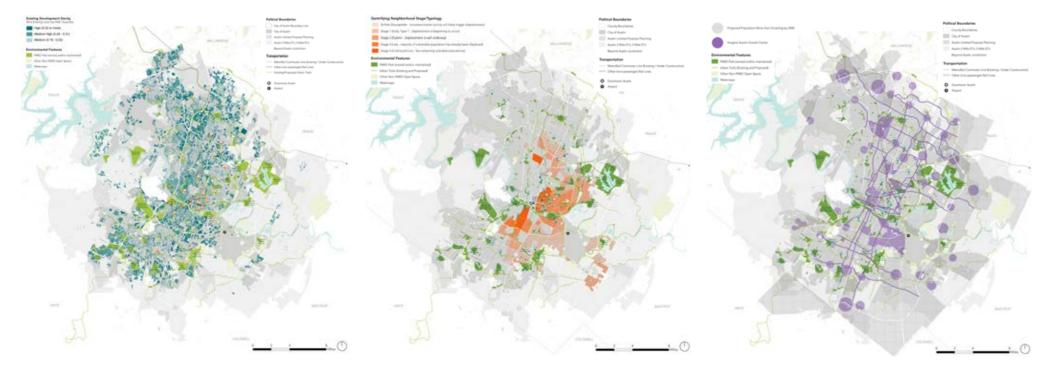
Scored poorly in: attractively designed and coordinated park features, well-cared for vegetation and trees, and diversity of uses / activities



OUR PARKS, OUR FUTURE **NEEDS ASSESSMENT**



AUSTIN'S PROPOSED URBAN TRAIL NETWORK BASED ON STRATEGIC MOBILITY PLAN RECOMMENDATIONS





TH



MAPPING OF PARK ACCESS BY FOOT



URBAN CORE

1/4 MILE

OUR PARKS, OUR FUTURE **COMMUNITY SURVEYS**





NOVEMBER 27, 2018 - JANUARY 27, 2019

4,400 RESPONSES 9,000 COMMENTS



Cuộc Khảo Sát Ý Kiến về

Austin thường xuyên như thế nào? Hàng ngày
 Hàng tuần Hàng tháng
 4-6 lần một năm 1-3 lần một năm Không bao giờ viên nhiều hơn.

 Các nhóm hoạt động như câu lạc bộ đi bộ, nhóm c
 Các tổ chức liên đoàn thể thao Chương trình dành cho trẻ em Các sự kiện văn hóa và di sản Các buổi tụ tập và tiệc của khu phố Các buổi biểu diễn âm nhạc hoặc sân khấu Các chương trình về thiên nhiên ☐ Chiếu phim trong công viên ☐ Các chương trình nghệ thuật và nghệ thuật công c Các cơ hội phục vụ cộng đồng và tham gia tình ng

PARQUES FUTURO

Encuesta Planificación a Largo

La misión del Departamento de Parques ingles) de la Ciudad de Austin es inspirar protegerse y conectarse creando program naturales sostenibles y lugares públicos. ayudarán a definir las necesidades actual parques y espacios de recreación, así cor para las futuras generaciones.

1. En los últimos 12 meses, ¿qué tan segui de recreación de la Ciudad de Austin?

- Diariamente
- Semanalmente
- Mensualmente
- 4 6 veces por año
- 1 3 veces por año
- Nunca

Seleccione hasta (5) cinco *programas* asistencia a parques locales.

- Clases de actividad física como yoga, Zumba,
 P campamentos de entrenamiento/Boot Camps, 🛛 🛛 F
- o entrenamiento en circuitos □ Actividades de grupo como clubs de caminata,

ΠF

🗆 A

Concession

□ Otras actividades (por favor comentar)

- clubs de ciclismo y/o clubs de jardinería
- □ Ligas de deportes organizados Programación para niños

Eventos culturales y de herencia

□ Reuniones y Fiestas de vecindarios

City of Austin Parks and Recreation Long Range Plan Survey **STATISTICALLY-VALID SURVEY** OUR PARKS, OUR FUTURE ..helping organizations make better decisions since 1982 2019 City of Austin Parks and Recreation Long Range Plan Survey ETC Program Importance. In addition to assessing the needs for each program, ETC Institute also assessed the importance that residents place on each program. Based on the sum of respondents' top four choices, the two most important programs to residents were: 1. Farmers market (38%) and 2. Concerts in the park (29%) The percentage of residents who selected each program as one of their top four choices is shown in the chart below Q10. Programs That Are Most Important to Households

10%

20% 30% 40%

nt
2nd Most Important
3rd Most Important
4th Most Important

50%

Programming Needs and Priorities

JANUARY 2019 - MARCH 2019

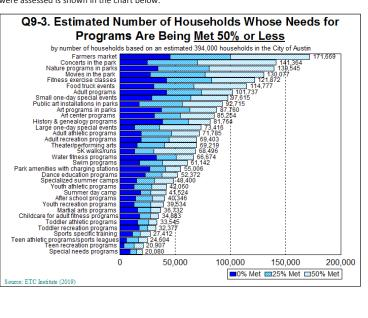
925 RESPONSES

Programming Needs. Respondents were also asked to identify if their household had a need for 34 recreational programs and rate how well their needs for each program were currently being met. Based on this analysis, ETC Institute was able to estimate the number of households in the community that had "unmet" needs for each program.

The seven recreation programs with the highest percentage of households that have an unmet need were:

- 1. Farmers market 171,669 households,
- 2. Concerts in the park- 141,364 households
- 3. Nature programs in parks 139,545 households
- 4. Movies in the park -130,077 households,
- 5. Fitness exercise classes- 121,872 households
- 6. Food truck events 114,777 households, and
- 7. Adult programs 101,737 households (or 29%).

The estimated number of households that have unmet needs for each of the 34 programs that were assessed is shown in the chart below.







IDENTIFYING PRIORITIZATION

COMPARE AREAS OF HIGH PARK NEED WITH PARK AMENITIES BY GEOGRAPHIC AREA

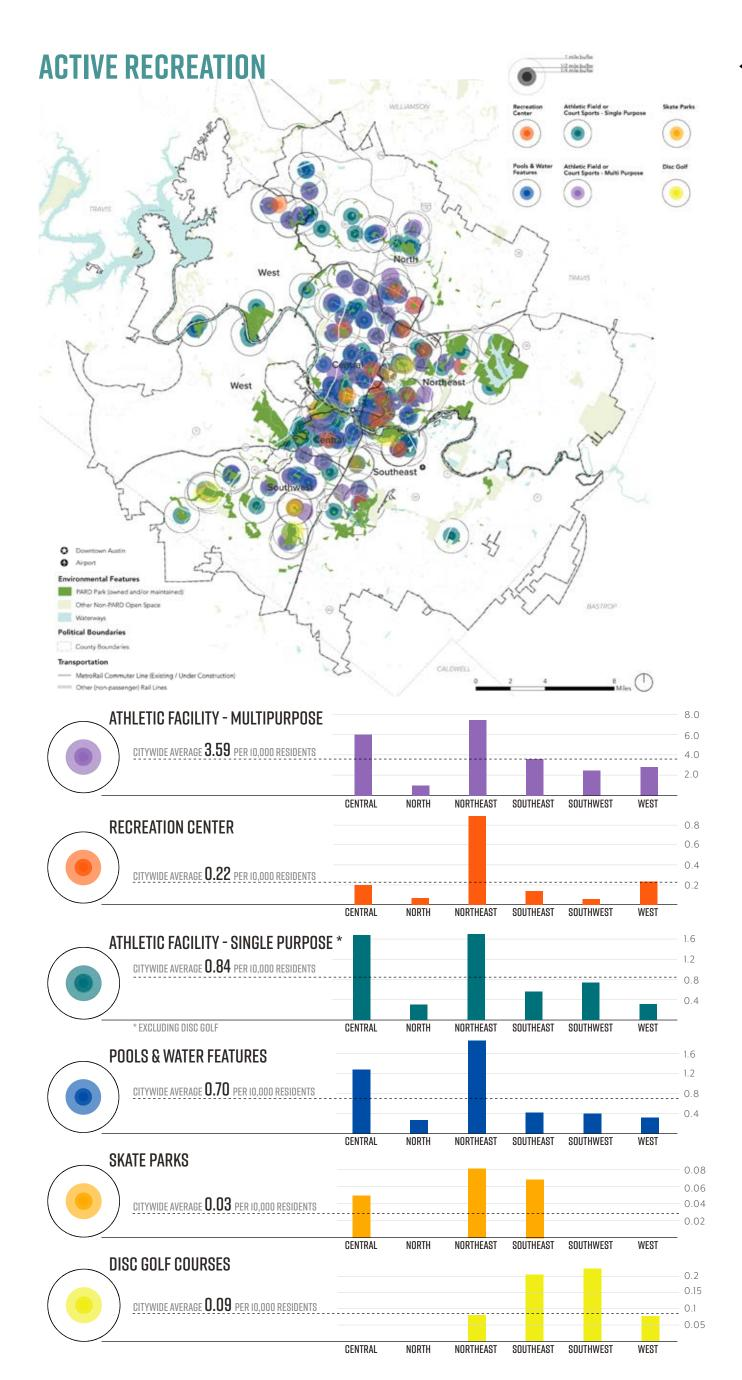
The LRP process includes detailed study of areas that are park deficient, as well as areas that have a high or low level of parks / programs compared to the city's average.

SCORING METHODOLOGY

To be developed for prioritization of PARD LRP investments.

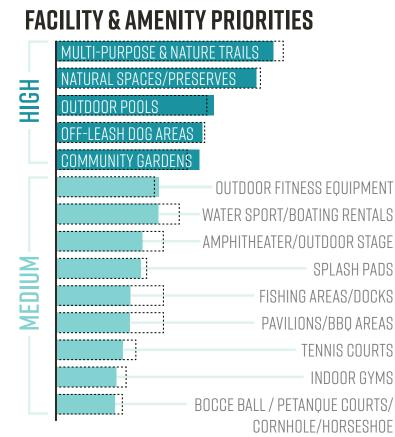
PUBLIC FEEDBACK LOOP

Continual feedback through ongoing meetings and activities with staff, stakeholders and the public combined with these analytical tools lead to prioritization and refinement of goals and strategies.



▲ ANALYSIS OF ACCESS TO AMENITIES AND PRIORITY **NEEDS BY COMBINED PLANNING AREA**

Feedback from surveys of central area residents closely match feedback from Austin residents as whole. Residents would like to see more trails, natural areas, outdoor pools, as well as farmers markets, events (concerts, nature programs, movies in the park) and exercise programs in parks.



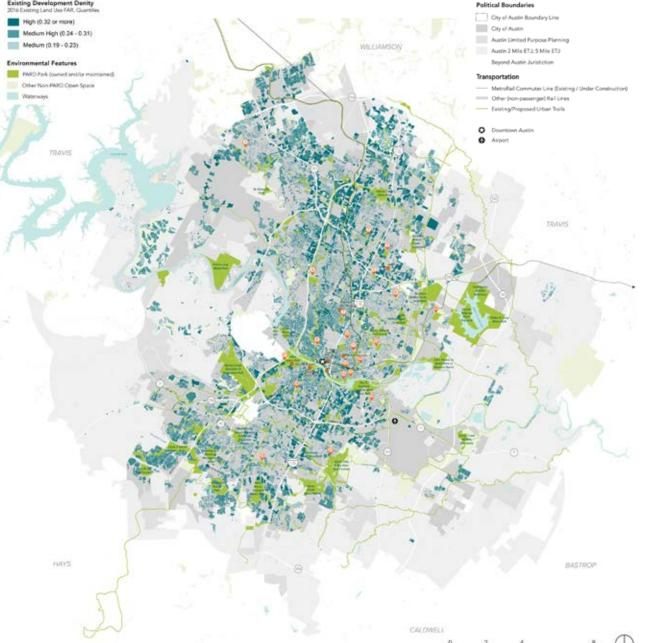




SPLASH PADS FISHING AREAS/DOCKS PAVILIONS/BBQ AREAS **TENNIS COURTS** INDOOR GYMS CORNHOLE/HORSESHOE

OUR PARKS, OUR FUTURE **DRAFT PLAN OVERVIEW**

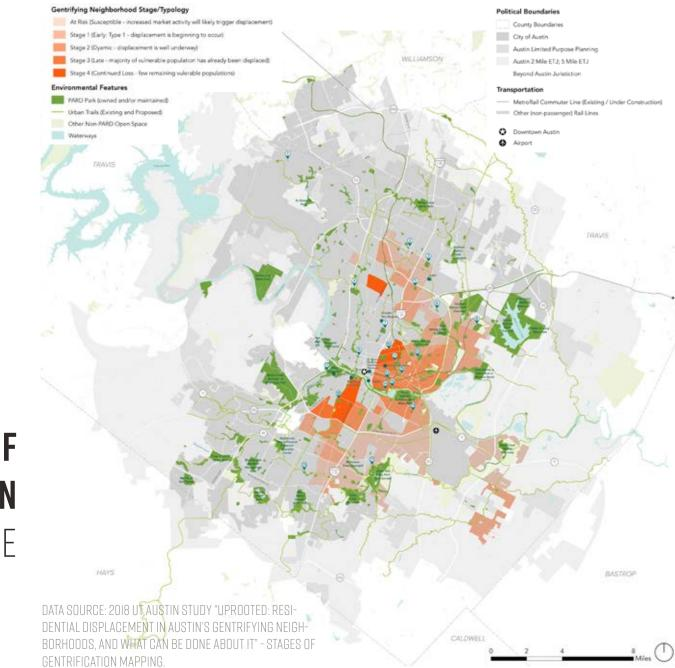




OUR PARKS, OUR FUTURE **GROWTH &**

PARK NEED ANALYSIS

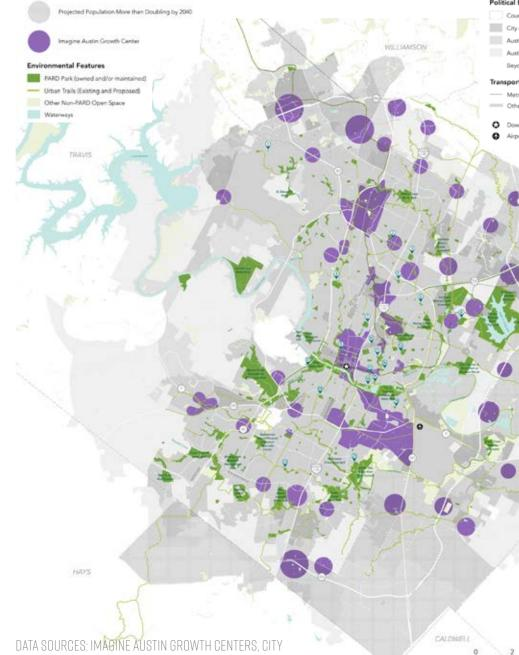
EXISTING HIGH-DENSITY AREAS OUR PARKS, OUR FUTURE



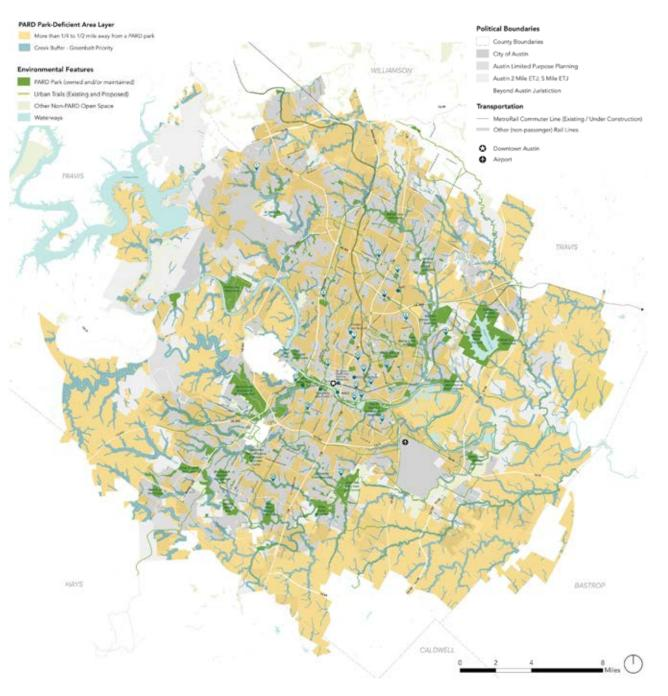
AREAS AT RISK OF GENTRIFICATION OUR PARKS, OUR FUTURE

DATA SOURCE: 2016 EXISTING LAND USE CITY OF AUSTIN

PROACTIVE PARK PLANNING IN HIGH GROWTH AREAS OUR PARKS, OUR FUTURE



OF AUSTIN OFFICIAL 2040 GROWTH PROJECTION.



IDENTIFYING AREAS THAT LACK PARKLAND OUR PARKS, OUR FUTURE

OUR PARKS, OUR FUTURE THEMES

Ten themes emerged from the numerous community engagement events and surveys completed as part of this planning process. Those themes along with the priority needs and citywide analysis form the basis of the system-wide recommendations to follow.

NATURAL EXPERIENCES

People express a desire for parks that feel more natural. This includes undeveloped, wild natural spaces, rustic finishes instead of paved areas and more native plants.

UNSTRUCTURED SPACES

In general, people care less about spaces for specific programming, opting for more multi-use spaces and preserving green, natural and open spaces.

GREEN INFRASTRUCTURE

Proactively use green infrastructure in parks to build a more resilient city. This includes stormwater management, flood protection, heat island effect mitigation, drought tolerance, and native planting/habitat areas.

LINEAR PARKS & TRAILS

People are more interested in parks that allow them to move (walk/run/bike) as opposed to staying in one place. There is an interest in nature and multipurpose trails within PARD parks as well as connectivity between parks along urban trails.

PROXIMITY & ACCESS

People are concerned about both the lack of parks near them and/or their ability to get to parks. This includes walkability issues, lack of adequate parking and the lack of public transit access.

URBAN SPACES

People express a concern that existing parkland in highdensity urban areas exists already at critical locations, but are underutilized The desire is for a renewed commitment to wellmaintained green spaces and enhanced programming in urban parks in high-density areas.

PARKS & ARTS/CULTURE

People express a desire for increased arts/culture programming in parks. This includes increased community-focused programming and more cultural centers that could host these kinds of programs.

EDUCATIONAL OPPORTUNITIES

People are interested in more hands-on educational opportunities. This includes youth education, art-based education and summer camps.

INCLUSIVITY

People express a desire for parks and programming to be more inclusive. This includes more publicity about activities, providing free parking, reducing fees that prevent low-income residents from participating, and increasing multi-generational programs and spaces.

CLEANLINESS & SAFETY

People are concerned that parks are not being adequately taken care of. This includes issues around lighting, shade, maintenance, recycling, bathrooms, off-leash dog areas and dog waste disposal. People also expressed concern about the issue of homelessness on many dimensions – safety, park cleanliness, humanitarian - and saw an opportunity to work with homeless population to improve park cleanliness & safety.









OUR PARKS, OUR FUTURE CITYWIDE **STRATEGIES**

B. EXPAND AND IMPROVE <u>Park access</u> for all **G.** ACTIVATE AND ENHANCE **URBAN PUBLIC SPACES** D. ALIGN PROGRAMS WITH COMMUNITY INTEREST E. OPTIMIZE AND IMPROVE <u>EFFICIENCY OF OPERATIONS</u>

ENSURE PARKLAND OFFERS RELIEF FROM URBAN LIFE ASEGURAR QUE LOS PARQUES SEAN ALIVIO EN EL AMBIENTE URBANO


The impact of Austin's rapid growth is becoming apparent as Austinites increasingly confront the loss of natural areas and increased development. PARD has to guard the park system's role as a relief from and counterpoint to Austin's increasingly urban context. Likewise, the parks must become more flexible and multipurpose to support a higher intensity and wider variety of park users.

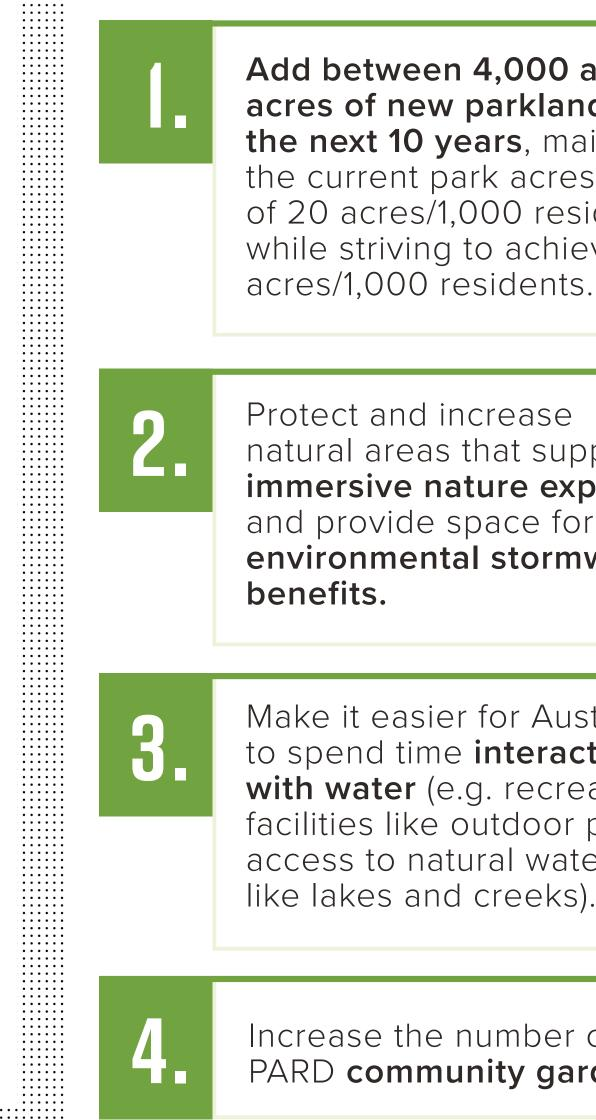
.

.

.

COMMUNITY ENGAGEMENT THEMES







Add between 4,000 and 8,000 acres of new parkland over the next 10 years, maintaining the current park acres standard of 20 acres/1,000 residents while striving to achieve 24

natural areas that support immersive nature experiences and provide space for environmental stormwater



Invest in **multi-purpose**, unstructured spaces capable of supporting flexible uses. Park elements like small plazas or pavilions with electrical/water hookups, moveable furniture, and multi-purpose athletic fields allow for informal use of space while maintaining a natural, open feel.

6.

Provide dedicated off-leash dog areas in appropriate locations to ensure both dog-owners and non-dogowners can enjoy parks.

Make it easier for Austinites to spend time **interacting** with water (e.g. recreational facilities like outdoor pools and access to natural water bodies like lakes and creeks).

Increase the number of PARD community gardens. 7/

Protect and manage natural areas to intentionally balance recreational use with environmental protection.

. **.** .

.


.

.

EXPAND & IMPROVE PARK ACCESS FOR ALL EXPANDIR Y MEJORAR ACCESO A LOS PARQUES PARA TODOS

Providing equitable access for all residents is a priority for PARD, and accessibility has been identified as an issue during the LRP Process. PARD can increase accessibility for all by improving trails, signange, communications, and wayfinding, among other things. Any future investment in parks, trails, and associated facilities should be ADA compliant.

COMMUNITY ENGAGEMENT THEMES







Prior to any significant master plan Achieve a more even geographic 6. distribution of facilities that have a or development, work with partner organizations and current and longstrong citywide interest. time residents to ensure **community** involvement in the process. Aspire to provide **universal access** (e.g. all ages, all abilities). Park Invest in the acquisition of new spaces should be accessible, to parkland that can make parks a the greatest extent feasible, by part of everyday life in existing everyone regardless of age, ability, and future underserved areas. or language. Strive to create equal access for all Austinites by reducing barriers to use. Increase the number of entrances and access points to existing parks in order to expand the number of Improve **signage** and 8. residents within walking distance wayfinding markers at entrances and along trails to help park users navigate with confidence. Increase multi-use and nature trails within the existing PARD 9. park system and continue to acquire land for linear parks and

Support the efforts of the Austin Strategic Mobility Plan, city departments, and partners in advancing the **mobility network** beyond the PARD park system.



Improve the **web-based** information describing the park system to help people quickly find the amenities and experiences they are seeking.

Work with Austin Transportation Department to evaluate the need and appropriate fee structure for private car parking areas.

• • • • • • • • • • • • • • • •

.

.

.

.

.

.

. .

ACTIVATE & ENHANCE URBAN PUBLIC SPACES AVIVAR Y REALZAR LOS ESPACIOS PÚBLICOS URBANOS

The strength of Austin's park system has historically revolved around the iconic natural features and large parks; however, its downtown squares and urban parks have been overlooked and underestimated. These spaces can be activated to extend the benefits of parks to more people through a flexible, partnershipcentric approach that expands and enhances use of our public spaces.

COMMUNITY ENGAGEMENT THEMES







Build on the Downtown Austin Alliance's Downtown Parks Vision to holistically elevate the quality of the

4.

Continuously monitor and provide a clear picture of cost and revenue information to the community, including community and economic impacts associated with large events.

Invest in more lighting and increased staff and especially along trails and pathways to ensure parks



Increase the number of Farmers Markets associated with parks and open spaces.

programming and amenities (e.g. temporary seating or play equipment) in urban public spaces within and



Expand PARD's **Historic Preservation and Heritage** Tourism Program to protect, restore, and promote the cultural and historic resources of the park system.

ALIGN PROGRAMS WITH COMMUNITY INTEREST ALINEAR LOS PROGRAMAS CON LOS INTERESES DE LA COMUNIDAD

While there is a high demand for more programs at parks, there is also a strong interest in Austin for natural experience and unprogrammed spaces and activities. As the needs and interests of residents change, program offerings should be evaluated and adjusted to reflect the most relevant programs as needed.

.

.

•••••

. .

.



COMMUNITY ENGAGEMENT THEMES







Explore partnership strategies to **increase low**income access to PARD programming.

Increase Adult and Senior active recreation, naturebased and arts & culture.

5.

Leverage "pop-up" programming and temporary uses (e.g.

beer gardens, seasonal markets, parklets, exercise classes, etc.) to activate public spaces and expand access to programs typically held in recreation and cultural centers.

diversity, and equitable distribution of arts and culture programs being offered through PARD.

6.

Continually assess community needs and proactively plan for recreation programming that aligns to these needs and trends.

•••••

. .

• • • • • • • • • • • • • •

. .

.

•••••

.

.


•••••


OPTIMIZE & IMPROVE EFFICIENCY OF OPERATIONS APROVECHAR LO MEJOR POSIBLE Y MEJORAR LA EFICIENCIA DE LAS OPERACIONES

Leverage partnerships and revenue opportunities to elevate the quality of PARD operations and maintenance while upholding equitable park access and ensuring a sustainable and well-balanced PARD budget.



COMMUNITY ENGAGEMENT THEMES





Engage with and provide work opportunities in parks to help people experiencing homelessness (e.g. the Workforce First program that pays individuals experiencing homelessness to help remove trash in public parks).



Improve the value and awareness of the parks and recreation system offerings to the community.



Consolidate and improve efficiency of maintenance operations, administrative and program management functions to a central location with appropriate level of office space and facilities.



Develop a clear organizational framework for PARD partnerships that is equitable, supportive of PARD's mission and goals, and is regularly evaluated to track and monitor impacts and outcomes.



Work with partners to improve existing parks, trails, and facilities by creating and implementing master plans.

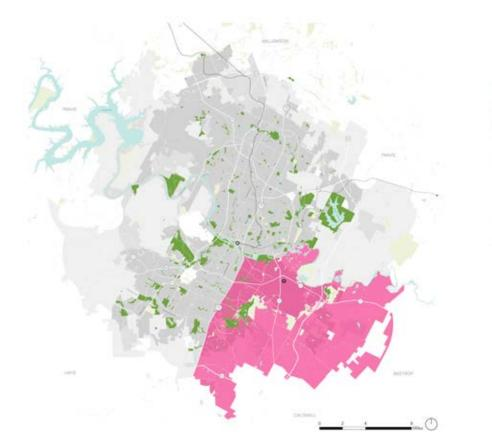


Pursue sustainability and resiliency goals in all PARD facilities.

OUR PARKS, OUR FUTURE DISTRICT-LEVEL RECOMMENDATIONS

Planning area specific recommendations are included based on the the five city-wide strategies and the specific needs and priorities of each combined planning area.

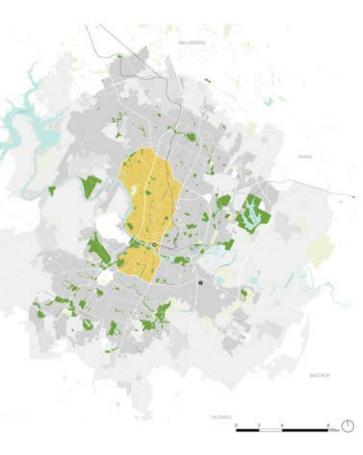
SOUTHEAST

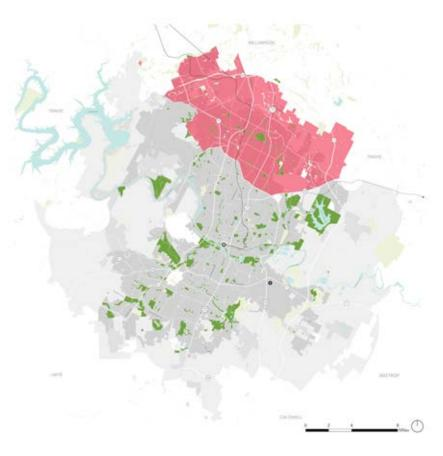


CENTRAL

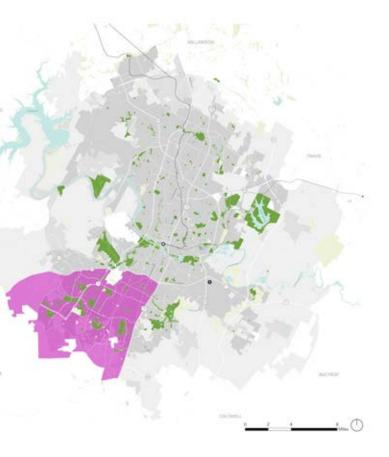


EAST

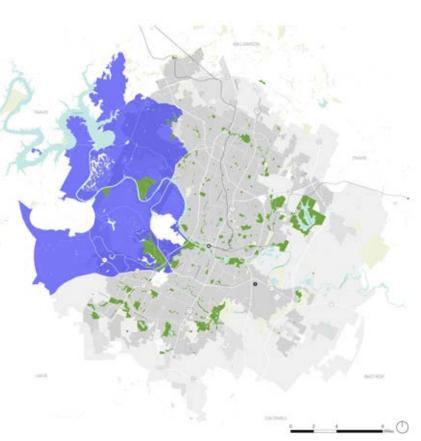




SOUTHWEST



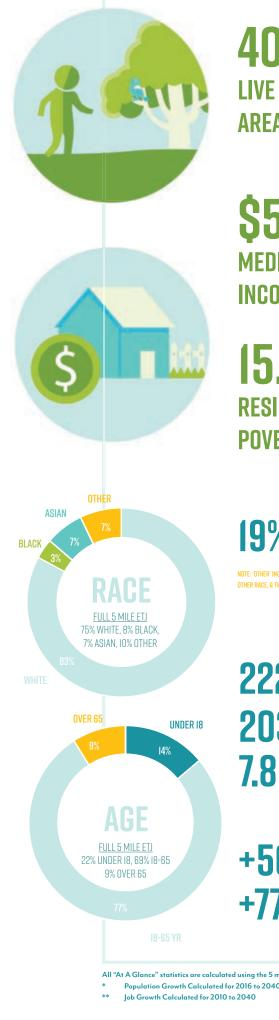
WEST





CENTRAL COMBINED PLANNING AREA RECOMMENDATIONS ÁREA DE PLANIFICACIÓN COMBINADA AL CENTRAL

AGLANCE



40% OF RESIDENTS LIVE IN PARK DEFICIENT **AREAS** [FULL 5 MILE ETJ: 51%]

\$58,474 **MEDIAN HOUSEHOLD INCOME (2017)** [FULL 5 MILE ETJ: \$73,800]

15.8% **RESIDENTS LIVING IN POVERTY (2017)** [FULL 5 MILE ETJ: 13.5%]

19% HISPANIC [FULL 5 MILE ETJ: 35%]

NOTE: 'OTHER' INCLUDES AMERICAN INDIAN OTHER RACE, & TWO OR MORE RACES

222,537 JOBS **203,740** RESIDENTS **7.8** PEOPLE PER ACRE [FULL 5 MILE ETJ: 5.7]

+50% POP. GROWTH BY 2040* +77% JOB GROWTH BY 2040**

- All "At A Glance" statistics are calculated using the 5 mile ETI boundary NOT the City of Austin boundar
- Job Growth Calculated for 2010 to 2040

DRAFT RECOMMENDATIONS RECOMENDACIONES PRELIMINARES

PARK DEVELOPMENT & IMPLEMENTATION

- + ADAMS-HEMPHILL NEIGHBORHOOD PARK develop and implement vision plan, improve accessibility and key amenities
- + BARTON CREEK GREENBELT improve access points, signage and wayfinding
- + BLUNN CREEK PRESERVES improve access, trailhead, and nature play
- + BRUSH SQUARE master plan implementation
- + COVERT PARK AT MT. BONNELL design and construction
- + DOUGHERTY ART CENTER AT BUTLER SHORES complete design and implementation
- + ELISABET NEY MUSEUM development of visitors center on north side of Waller Creek
- + GROVE AT SHOAL CREEK park system master plan implementation, includes dog park
- + LAMAR BEACH master plan implementation
- + MAYFIELD PARK rehabilitate buildings, grounds, and ponds
- + OLD BAKERY EMPORIUM & VISITORS CENTER rehab and plaza renovation
- + PERRY NEIGHBORHOOD PARK work with AISD to improve neighborhood access
- + SEAHOLM WATERFRONT master plan implementation
- + SOUTH AUSTIN NEIGHBORHOOD PARK master plan implementation, includes trail & multiuse field improvements
- + STECK VALLEY GREENBELT improvements and pocket park development
- + REED NEIGHBORHOOD PARK continue renovations
- + WALSH BOAT LANDING implement improvements
- + WEST AUSTIN NEIGHBORHOOD PARK master plan implementation, includes addressing failing retaining walls
- + WALLER CREEK continue to collaborate with Waller Creek Conservancy improvements
- + WOOLDRIDGE SQUARE master plan implementation
- + ZILKER METROPOLITAN PARK construct loop trail extension and bridge; master plan implementation including: Eliza Springs Historic Amphitheater Rehab, Sunken Gardens Rehab, Zilker Gardens Rehab, Zilker Clubhouse Rehab
- + Work with AISD to implement parks at: Pre-K Schools: Uphaus Early Childhood Center, Read Pre-K Demonstration Elementary Schools: Webb Primary, Gullet, Reilly, Wooten, Pillow, Brentwood, Brown, Lee, Pease, Ridgetop, Dawson, Travis Heights, Zilker, Galindo, Barton Hills, Becker, Doss, Hill, Bryker Woods, Casis, Mathews, Highland Park, Austin St Hospital

Middle Schools: Lamar, Burnet, Webb, Murchinson, O. Henry Middle & High Schools: Richards School For Young Women Leaders High Schools: Mccallum, Travis, Premier at Travis, Anderson, Austin, Travis County Juvenile Detention Center, Phoenix Academy, Leadership Academy Special Needs: Rosedale

+ SHOAL CREEK - reestablish the trail connection in landslide area

ENVIRONMENTAL IMPROVEMENTS

PARTNERSHIPS

- + BRACKENRIDGE TRACT work with UT to retain golf and/or recreational opportunities
- + NORWOOD HOUSE continue to collaborate with the Norwood Foundation to rehab the house and implement the master plan
- + PEASE DISTRICT PARK continue to collaborate with Pease Park Conservancy on improvements
- + SHOAL CREEK CORRIDOR continue to collaborate with Shoal Creek Conservancy on improvements
- + TOWN LAKE HIKE AND BIKE TRAIL work with UT to promote park trail connectivity to Red Bud Isle

ACQUISITIONS

- + BLUNN CREEK TRAIL extension to LADY BIRD LAKE BOARDWALK TRAIL
- + WEST AND EAST BOULDIN CREEK GREENBELT acquisition and trail development
- + New parkland within park deficient areas

MASTER PLANNING

- + BEVERLY S SHEFFIELD NORTHWEST DISTRICT PARK including Level 2-3 development
- + BUTLER SHORES
- + GILLIS NEIGHBORHOOD PARK including reinvestment in key amenities
- + ZILKER METROPOLITAN PARK including Umlauf, Zilker Botanical Garden, and Austin Nature & Science Center

FEASIBILITY STUDIES

+ HANCOCK GOLF COURSE - study feasibility of golf and other recreational opportunities that can enhance sustainability of course

WHAT DID WE MISS?



- 1. Talk to us and review the **Citywide Strategies**
- 2. Provide feedback on **Combined Planning Area** Recommendations
- 3. Tell us about your next park action / how you will get involved?
- 4. Create a bumper sticker!
- 5. Make sure we have your email for updates

WHAT WE NEED FROM YOU TODAY TODAY'S MEETING



Please review the Draft Plan online & provide your feedback!

www.austinfutureparks.org

Available for comment through September 9th

Stay tuned for Pop-up Information

WHAT WE NEED FROM YOU THIS SUMMER

NEXT STEPS



STAY CONNECTED

Kim McKnight, Project Lead Park Planning Division

E: Kim.McKnight@austintexas.gov

Nancy O'Neill, Project Manager, WRT

E: noneill@wrtdesign.com

