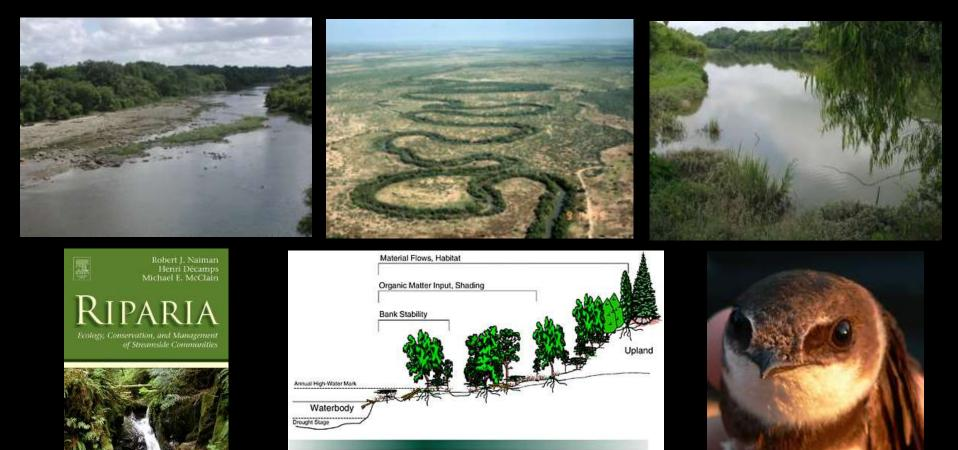




## Riparia: Life at the Edge

Kevin M. Anderson, Ph.D. Austin Water – Center for Environmental Research

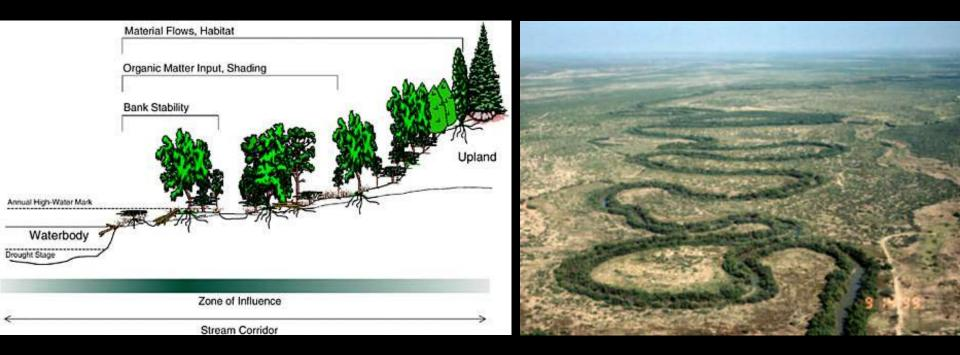


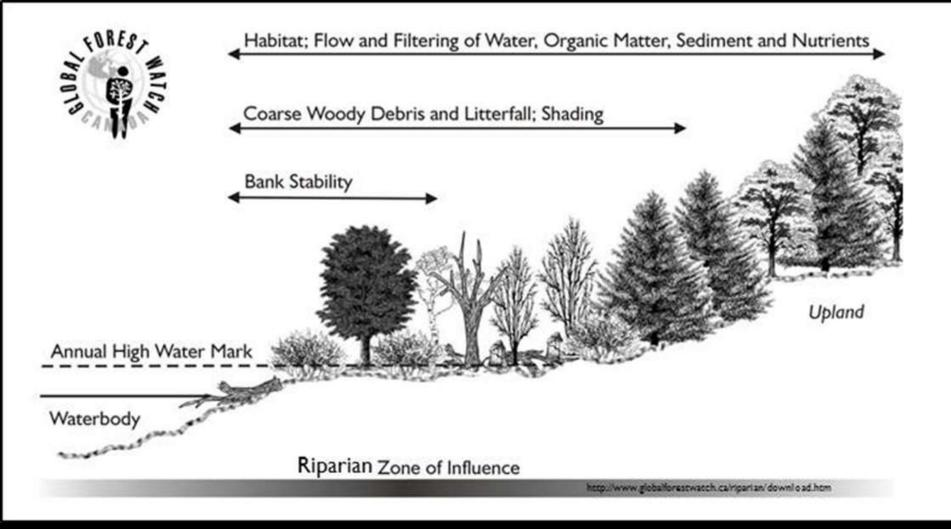
Zone of Influence Stream Corridor

## Riparian Zone = Waterway Margins

#### Riparian areas are transitional zones between terrestrial and aquatic ecosystems.

#### Vary in width depending on influence of water





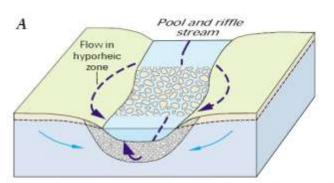
Riparian zones include those portions of terrestrial ecosystems that significantly influence exchanges of energy and matter with aquatic ecosystems.

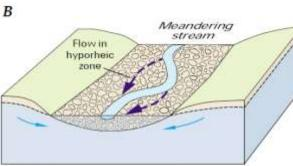
**Hydric Soils** 

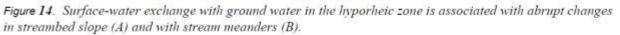
## Subsurface Habitat – The Microbial Zone

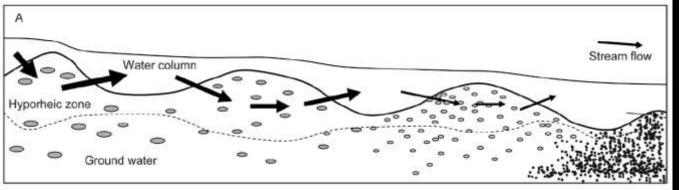
Streams exchange water, nutrients, and organisms with surrounding aquifers.

The interstitial, water-filled space beneath river beds, where most active aquifer-river water exchange occurs and is an important habitat for a number of aquatic organisms and for fish spawning.














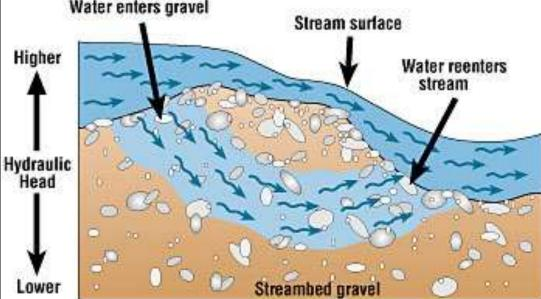



## **Beneath the Benthos**

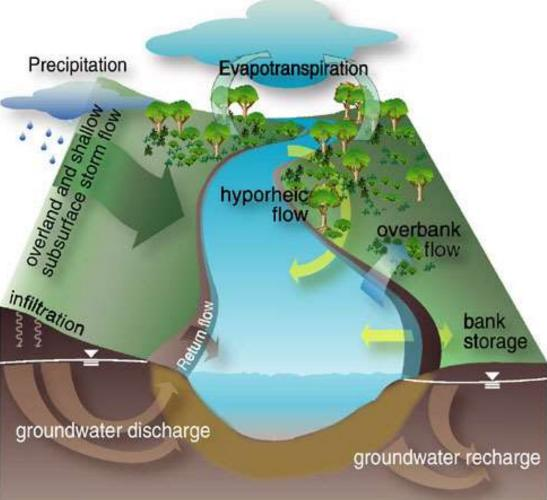
# The Hyporheic Zone











## Hydrogeology – Alluvial Aquifers and Hyporheic Flows

Hyporheic Flows hypo (below) and rheos (flow)

They are areas through which surface and subsurface hydrology connect water bodies with their adjacent uplands.





Hydrogeology of the River The Alluvial Aquifer and Hyporheic Research 2007-23 Dr. Bayani Cardenas







WATER MANAGEMENT AND HYDROLOGICAL SCIENCE TEXAS A&M UNIVERSITY

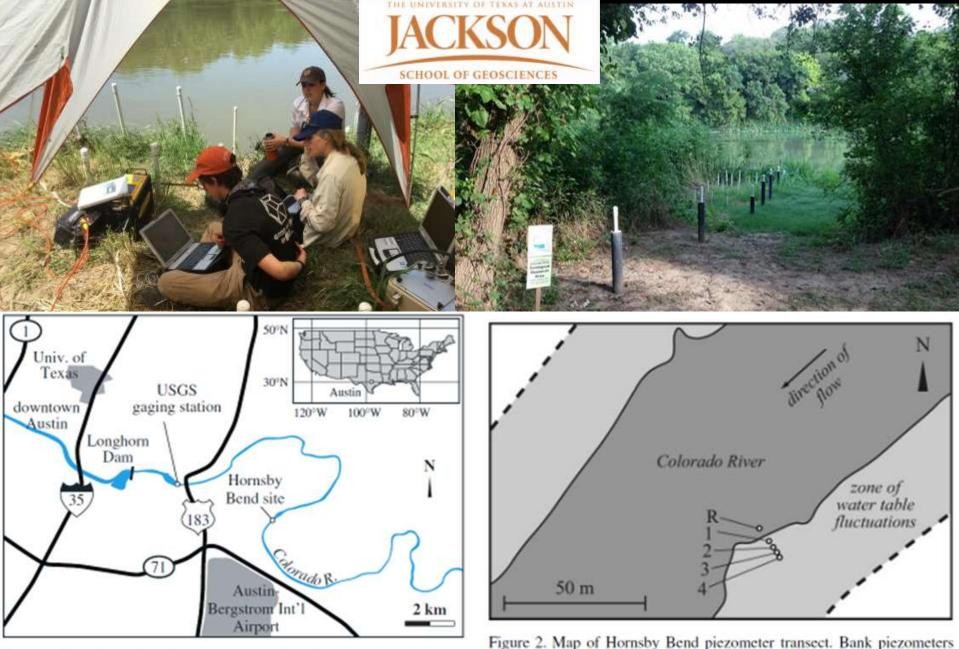

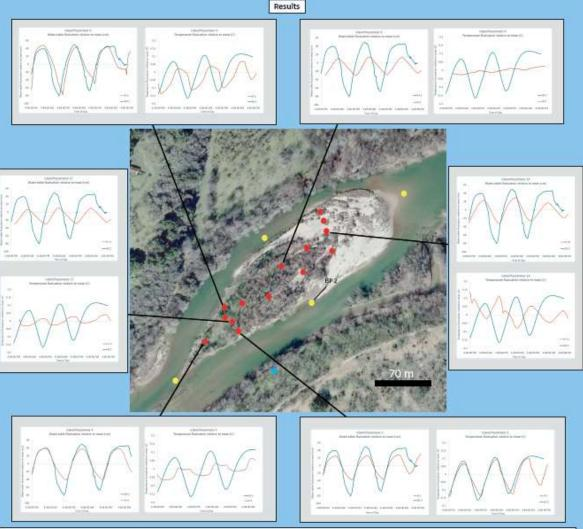


Figure 1. Location of study site on the Colorado River in relation to Austin, Texas, USA. USGS gaging station 08158000 is 2 km downstream from Longhorn dam, and the study site is another 13 km downstream

Figure 2. Map of Hornsby Bend piezometer transect. Bank piezometers are numbered in order of distance from the river, and the river stage recorder is denoted as (R). Dashed lines indicate the estimated extent of dam influence on the water table







Figures 7-3.8. Map of Hormsby fand Juliand shouling the locations of Island (red), Instrumer (palices), and Sank (doa) placementers, and time series date of water table and temparature fluctuations relative to a mean. Island placementer (39) data is coupled with instrumer placementer (34)







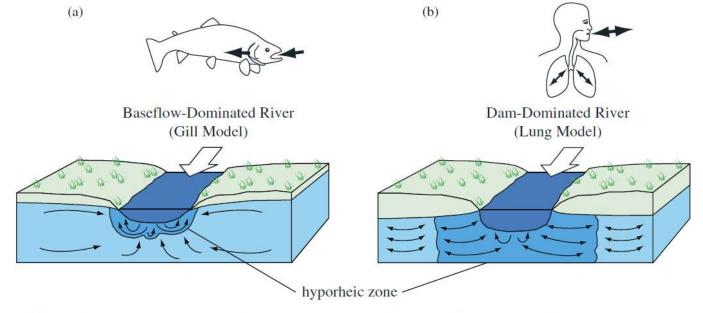


Figure 10. (a) Conceptual model of a natural river-groundwater system in a reach dominated by baseflow. During most of the year, groundwater flows steadily through the riparian aquifer in one direction like water through a gill. Groundwater discharge to the river limits the size of the hyporheic zone. (b) Conceptual model of a river-groundwater system downstream of a dam. Due to frequent stage fluctuations, river water flows in and out of the riparian aquifer like air flowing in and out of lungs. The hyporheic zone includes all flow paths that start and end in the channel





## The Riparian Sponge

- One of the attributes of a properly functioning riparian area is the sponge effect and water storage capacity within the riparian area.
- This large absorbent sponge of riparian soil and roots will soak up, store, and then slowly release water over a prolonged period.
- This riparian sponge can be managed in a way to greatly increase and improve this storage or it can be managed in a way to decrease and degrade water storage.



## Alluvial Aquifers and the Riparian Sponge

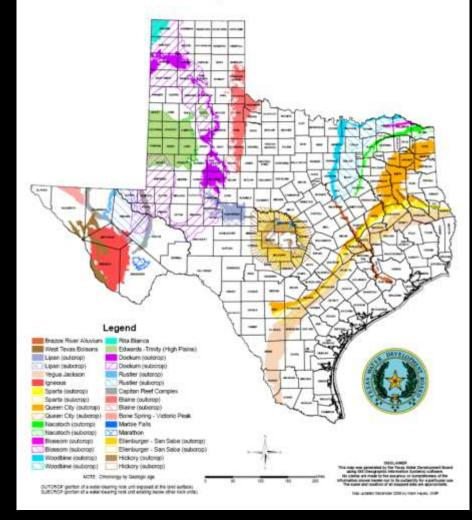


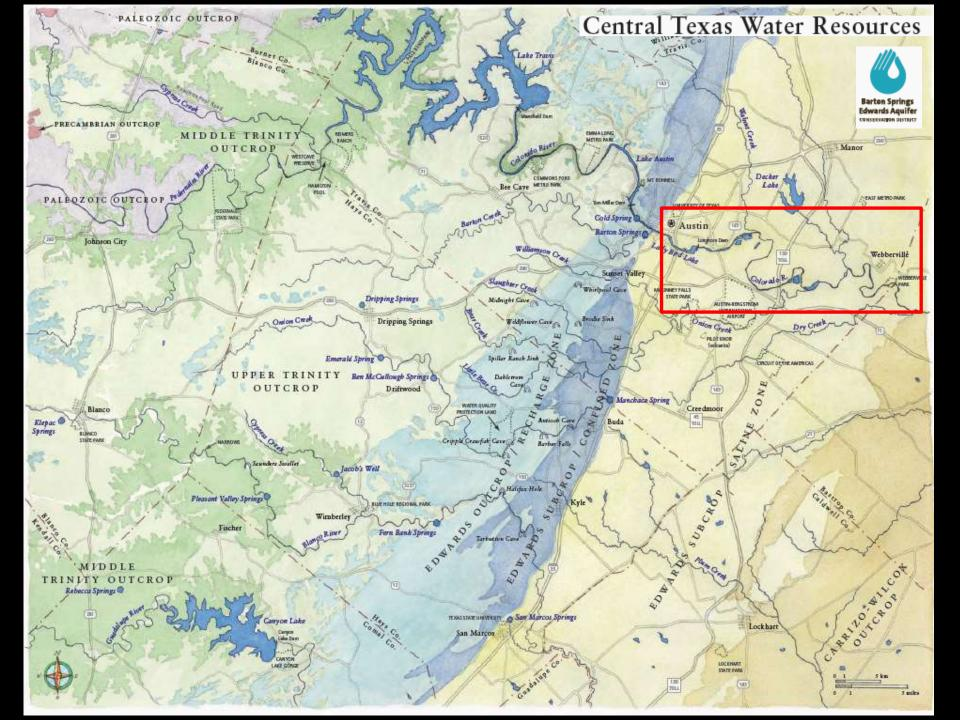
Storage capacity – Bear Creek, Central Oregon study 12 acres of riparian area per mile = 12 acre feet of water per mile

#### Riparian Water in Texas? Alluvial Aquifers?

#### Major Aquifers of Texas Legend Pecos Valley Seymour Gulf Coast Carrizo - Wilcox (outcrop) Carrizo - Wilcox (subcrop) Hueco - Mesilla Bolson Ogailaia Edwards - Trinity Ptateau (outcrop) Edwards - Trinity Plateau (subcrop) Edwards BFZ (outcrop) Edwards BFZ (subcrop) Trinity (outcrop) Trinity (subcrop) NUTE: Chicotopy by Destops age 1200 period a significant of a second at the second the unless Departure 2218 to their report COP

#### Minor Aquifers of Texas





# EUSH **The Colorado River** ABRCP Corridor **Alluvial Aquifer** Rive do **Alluvial Soils** Bastrop HWYT Austin-Houston Black-Stephen (TX035) Bastsil-Travis-Silstid (TX041) Bergstrom-Smithville-Ships (TX044) Bosque-Frio-Lewisville (TX066) Crockett-Wilson-Gowen (TX121)

10

Miles

6

8


Edge-Tabor-Gredge (TX161) Heiden-Ferris-Altoga (TX226) Houston Black-Heiden-Altoga (TX235) Padina-Silstid-Chazos (TX390)

STATSGO (State Soil Geographic Database)

Texas Riparian Association - Founded 2001

Mission: Encouraging healthy riparian systems in Texas Texas - 3,700 named streams and 15 major rivers www.texasriparian.org











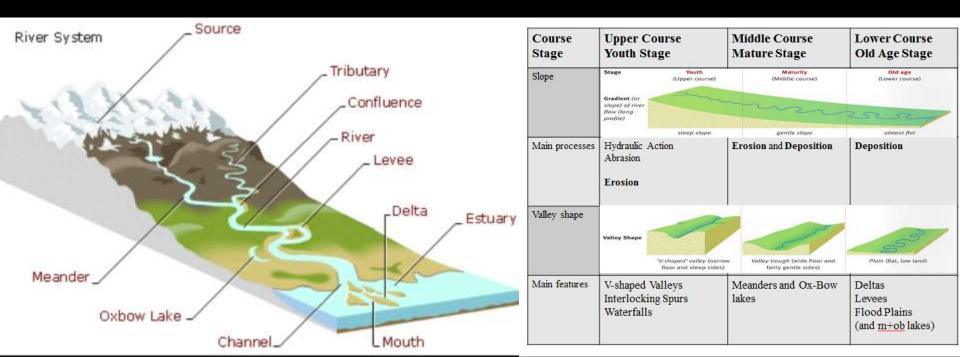
### **Riparian Zones and the River Course**

## Fluvial Geomorphology and Riparian Ecology


The Upper Course: steep and rugged

The Middle Course: winding sedately through wide valleys

The Lower Course: a somewhat aimless course toward final extinction



### The Upper Course - Youthful Headwaters



The Upper Course Critical Riparian Zone Shade and Plant Material

- <u>Shade</u> In temperate environments, small streams tend to be <u>shaded by an</u> <u>interlocking</u>, <u>overhead tree canopy</u>.
- Such conditions result in <u>cool, well-oxygenated streams</u> that are abundantly supplied with <u>a food base</u> of plant material.
- Fine particles of organic matter are released as the plant material is broken down by biological communities in the streams
- The foundation of the aquatic food web





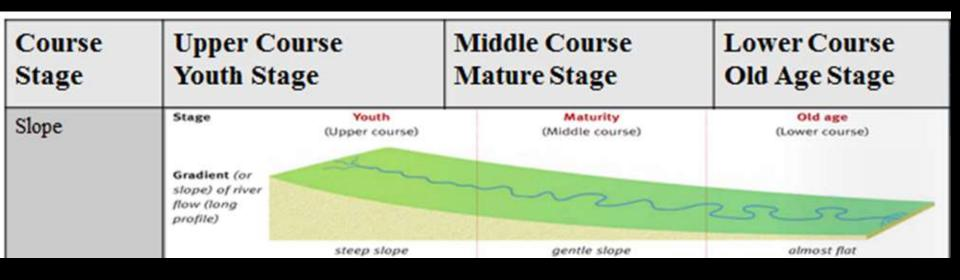
Upper Course – Arid Southwest Critical Riparian Area



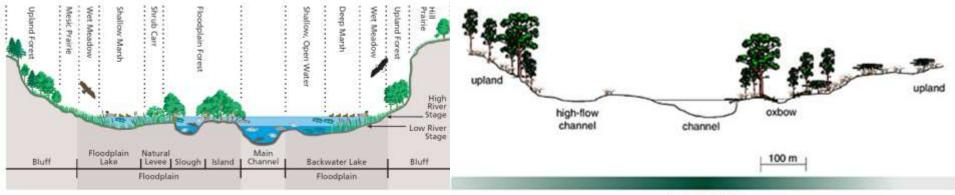
## The Middle Course

Winding Sedately – Erosion and Deposition

Sinuosity is inversely proportional to slope

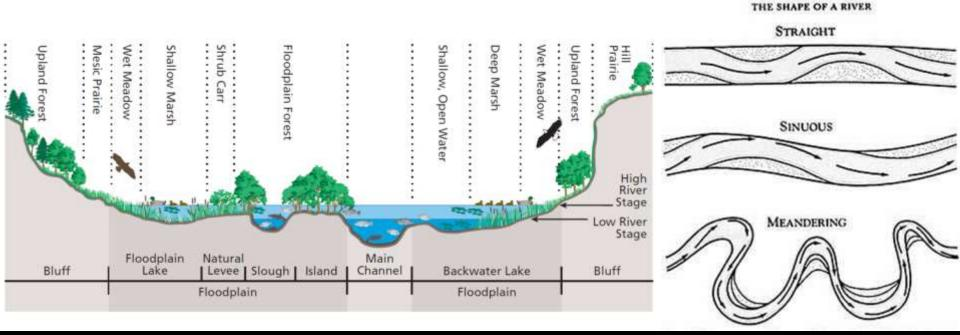


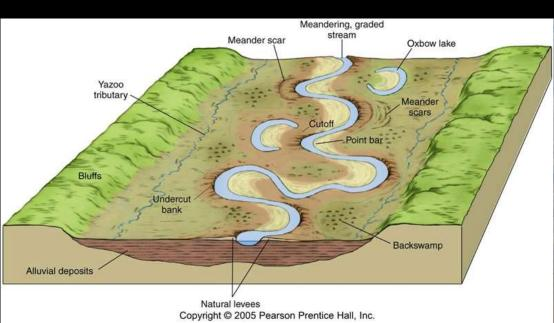




Zone of Influence

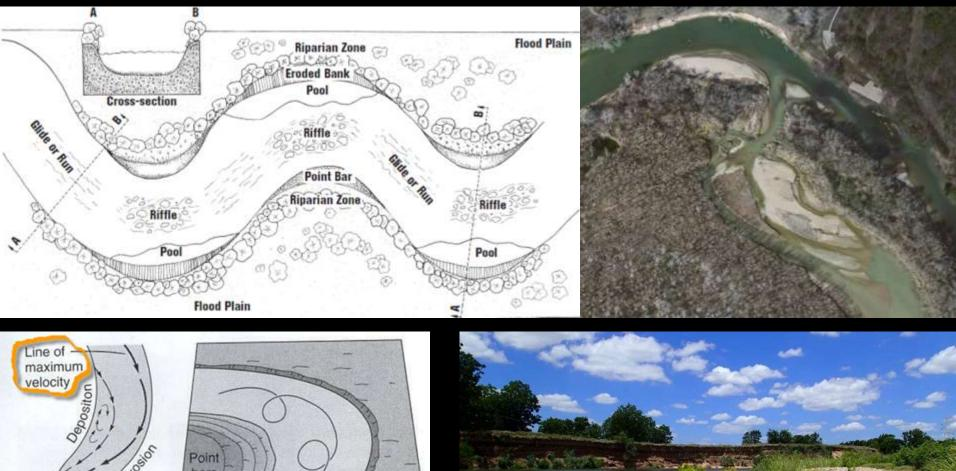
## The Meander Belt – Diverse and Dynamic Riparian Habitat



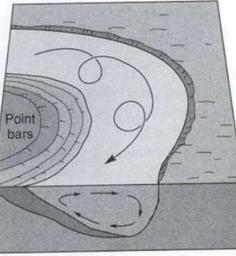




#### **Erosional Zone and Depositional Zone**









Helical flow in a meander.

# The Middle Course Wider Channel = More Solar Energy

- At some point along their path to the sea, rivers have typically gained enough water and width to preclude interlocking tree canopies.
- Streams at this point are <u>warmer and less</u> <u>abundantly supplied with leaves</u> than was the case upstream.
- Open canopy, and fairly shallow water, means that <u>light can reach the river benthos</u>, increasing in-stream primary productivity.



#### Colorado River, Texas



## The Lower Course – Old Age

# A somewhat aimless course toward final extinction Wandering, Carrying, and Deposition



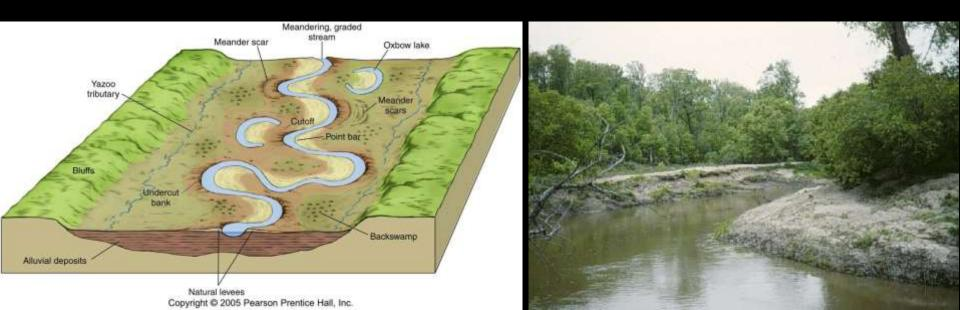
## Floodplains, Bottomland Forests, and Riparian Levees (More Next Month!)

<u>Floodplain</u> - a low-lying plain on both sides of a river that has repeatedly overflowed its banks and flooded the surrounding areas.

<u>Bottomland Forest</u> - When the floods subside, alluvium is deposited on the floodplain which can support a forest adapted to periodic flooding (hydric soils).

<u>Natural levees</u> - The larger materials, being heavier, are deposited at the river banks while the finer materials are carried and deposited further away from the river. The larger materials at the river banks build up into embankment called <u>levees</u>.

## Riparian vegetation required for deposition to build banks/levees!!



## **Riparian Vegetation and Abiotic Functionality**

The functionality of riparian zones is determined by a combination of factors –

- erosion
- deposition
- hydrology
- riparian vegetation


The most easily (and inexpensively) influenced factor is riparian vegetation





## Bank Stability = Roots

- A diverse plant community is critical to streambank stability.
- Stable streambanks usually <u>need a mix of species that include</u> <u>those with both fine roots and those with larger, more</u> <u>substantial roots</u>. In most cases, this requires a mixture of sedges or rushes, grasses and woody species.





Proper Functioning Condition (PFC)

Riparian areas are functioning properly when adequate vegetation is present to:

- <u>Dissipate stream energy</u> associated with high waterflows, thereby reducing erosion and <u>improving water quality and quantity</u>
- <u>Filter sediment</u>, capture bedload, and aid in floodplain development
- Improve flood-water retention and groundwater recharge
- Develop root masses that <u>stabilize</u> <u>streambanks</u> against cutting action and store water
- Develop <u>diverse ponding and channel</u> <u>characteristics</u> to provide habitat and the water depth and temperature necessary for fish, waterfowl, benthic macroinvertebrates, and other fauna
- Support greater biodiversity

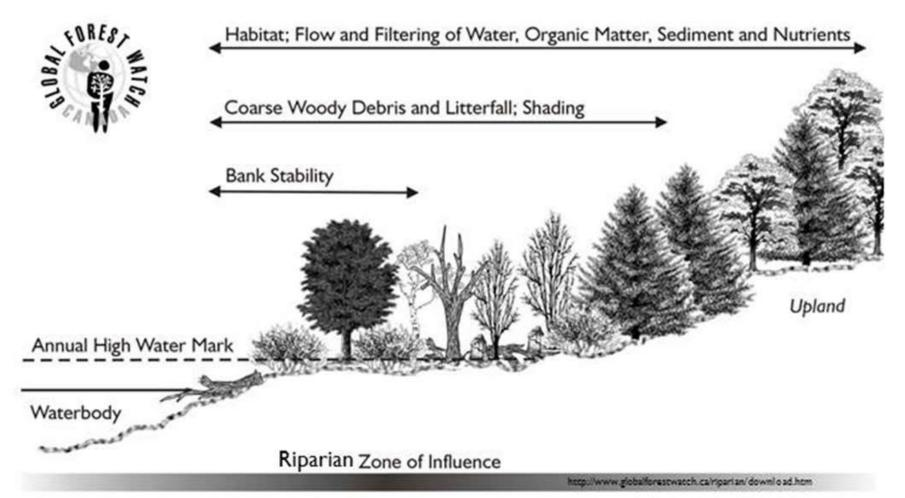




## **Riparian Vegetation**

- Plant community structured by hydrology
- Hydric Soils
- Different plant species support riparian zone ecosystem function.





#### **Riparian Vegetation**

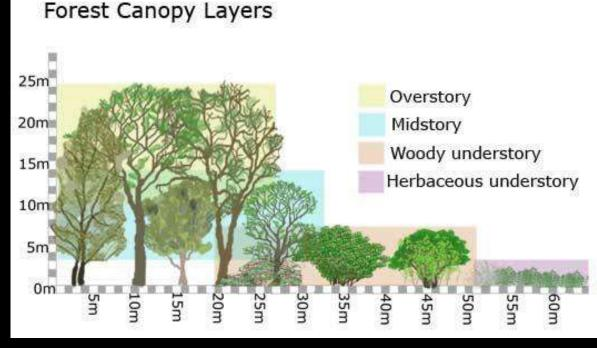
#### Riparian/Bottomland Forest and Open areas - "Bottomland prairies"

#### Above Permanent Waterline

American Elm	Hackberry
Honey Locust	Yaupon
Roughleaf dogwood	Cedar elm
Eve's Necklace	Eastern gamagrass
Box elder	Big bluestem
Buttonbush	Indiangrass
Green ash	Little bluestem
Baccharis	Virginia wildrye
Black willow	Texas bluegrass
Western soapberry	Purpletop
Pecan	Inland sea-oats
Bur oak	Texas wintergrass
Cottonwood	Maximilian sunflow
Sycamore	Illinois bundleflow
Little walnut	Dogbane
False indigo	Mustang grape
Wafer ash (Hop tree)	Herbaceous mimo
Live oak	Redbud
Mulberry	Gum Bumelia

ver





#### **Riparian/Bottomland Forest - Vertical structure**

### At Permanent Waterline, not saturated year-long

Elderberry	Amer
Buttonbush	Texas
Dwarf willow	Easter
Sandbar willow	Switcl
Black willow	Horse
Box elder	Soft r
Sycamore	Bulru
Cardinal Flower	Sedge
Roughleaf dogwood	Bushy
Bald cypress	Smart
Baccharis	Cattai
River Hemp [Sesbania]	Spiker

rican Elm Sophora (Eve's Necklace) rn Gamagrass hgrass etail ush shes 2S y bluestem tweed ils rushes







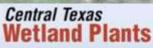
#### Permanently saturated (gravel bars)

## Or in the water (wetland plants)

**Bald Cypress** 

- Southern wildrice (Zizaniopsis)
- River Hemp [Sesbania]
- **Bulrushes**
- Horsetail
- **Rushes and Reeds**
- Sedges (have edges)
- Cattails
- Spikerushes
- Ludwigia









#### About This Guide

Central Texas Wetland Plants is a collection of institutional knowledge and photos taken in and around the Austin area. It is not intended to be comprehensive, but rather to be used as a supplement to other resources when identifying plants in Central Texas. Special Thanks to wetland biologist emeritus Mike Lyday, whose 20 years of service, dedication and expension subabished the foundation for wetland protection in the City of Austin.

#### Wetland Indicator Categories

- Obligate Wetland (OBL): Occur almost always in wetlands (probability >99%)
- Facultative Wetland (FACW), Usually occur in wetlands (67%-99%)
   Ensuitative (650), Ensuitative (back to secure it
- Facultative (FAC): Equally likely to occur in writiands or nonwetlands (34%–66%)
   Encultative Upland (FACI): Occassionally
- Excultative Upland (EACU): Occassionally found in wotlands (1%-33%)
   Obligate Upland (UPL): Occur almost
- always in nonwellands in the specified region

A positive (+) or negative (-) sign is used with the FAC category to indicate a regionally higher or inver frequency of being found in wetlands, respectively.

Photo credita: Mike Lyday, Bill Carr. Andrew Clamann, Morgan Grubbs, Emily Yeoman, and Scott Hiers Robert J. Naiman Henri Décamps Michael E. McClain

of Streamside Communities


#### RIPARIA Ecology, Conservation, and Management

靈

# Riparian Process Ecosystem Process

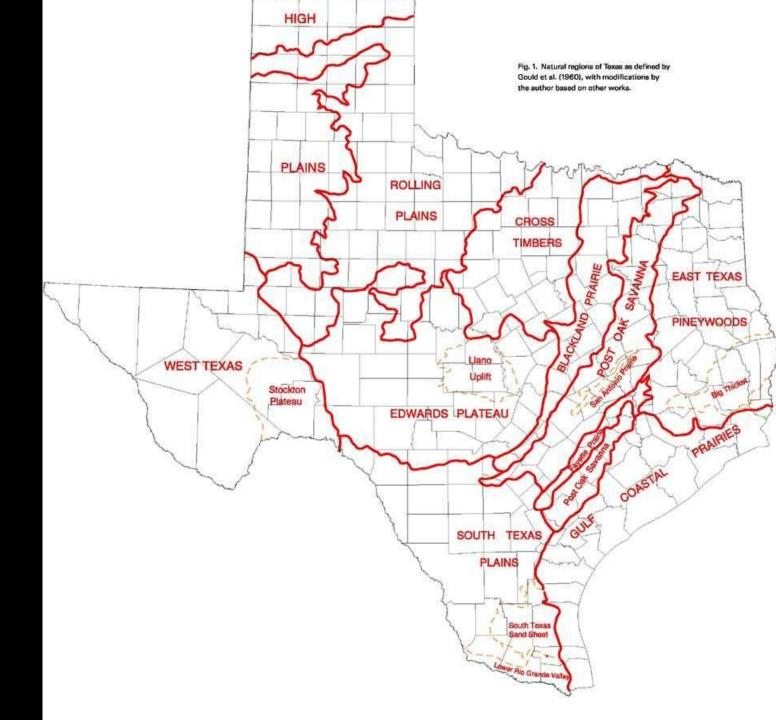
Types of Vegetation: olonizers Stabilizers Woody

#### Nonequilibrium dynamics

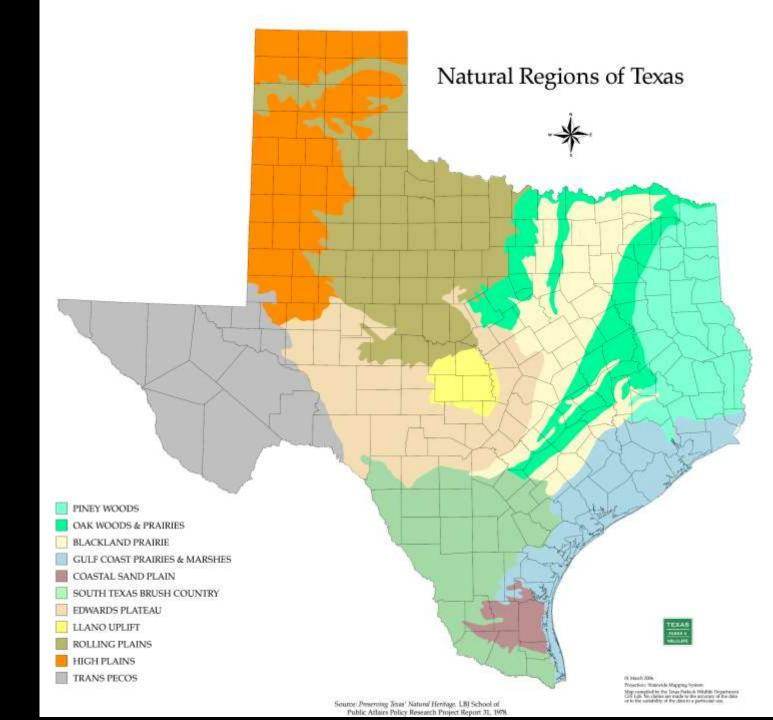




## Texas Riparian Ecosystems?



## Texas Riparian Ecosystems?



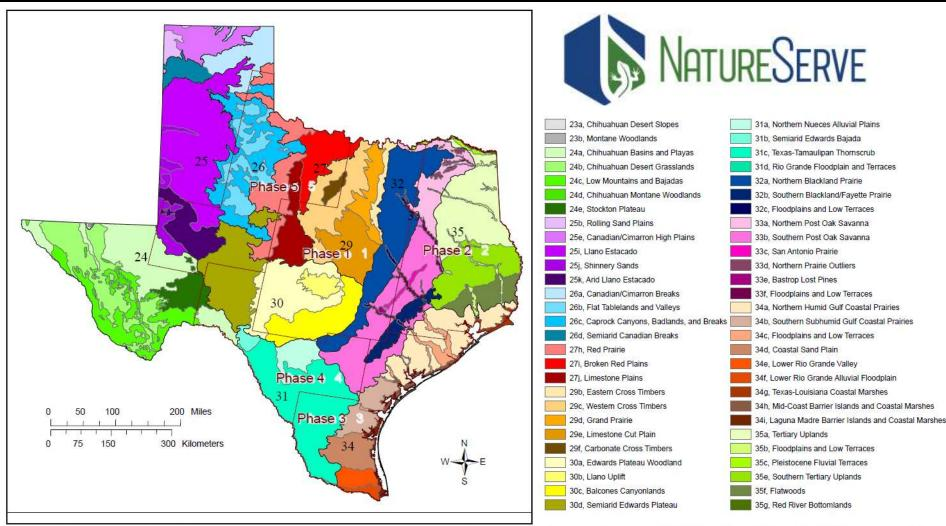


Figure 1. Texas Ecological Systems Mapping project phase map. Outlines of the phases correspond with the footprints of satellite scene data. The project will be completed in the early fall of 2012.

## Contemporary Ecology of Texas - Texas Ecological Systems Project

Part of the NatureServe Terrestrial Ecological Systems of the United States



#### Southeastern Great Plains Riparian Forest

Central Texas: Riparian Juniper Forest
 Central Texas: Riparian Live Oak Forest
 Central Texas: Riparian Hardwood / Evergreen Forest
 Central Texas: Riparian Hardwood Forest
 Central Texas: Riparian Evergreen Shrubland
 Central Texas: Riparian Deciduous Shrubland

Central Texas: Riparian Herbaceous Vegetation

#### Southeastern Great Plains Floodplain Forest

Central Texas: Floodplain Juniper Forest

Central Texas: Floodplain Live Oak Forest

Central Texas: Floodplain Hardwood / Evergreen Forest

Central Texas: Floodplain Hardwood Forest

Central Texas: Floodplain Evergreen Shrubland

Central Texas: Floodplain Deciduous Shrubland

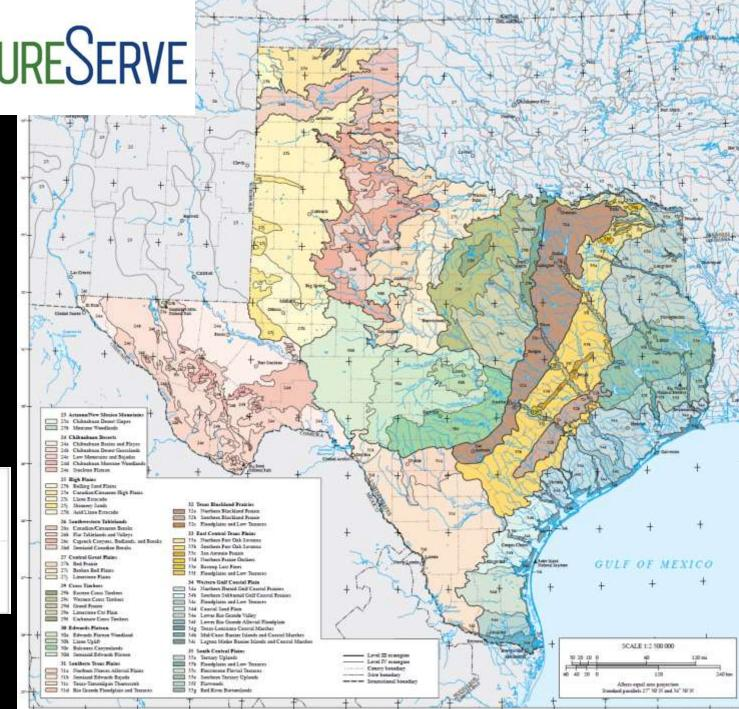
Central Texas: Floodplain Herbaceous Vegetation

# **NATURESERVE**

Contemporary **Texas Ecology** 

**Prospective** Ecology vs. Retrospective Ecology





### **Urban Riparian Restoration and Management**







Mowed



First Year Growth



5 to 10 Years





URBAN RIPARIAN SYMPOSIUM

February 8 - 10, 2023 San Marcos, Texas

- Networking
- Field Trips
- Presentation & Poster Sessions

Registration \$200 Link Below!









# **Riparian Faunal Biodiversity**






















Hungary The Tisza River

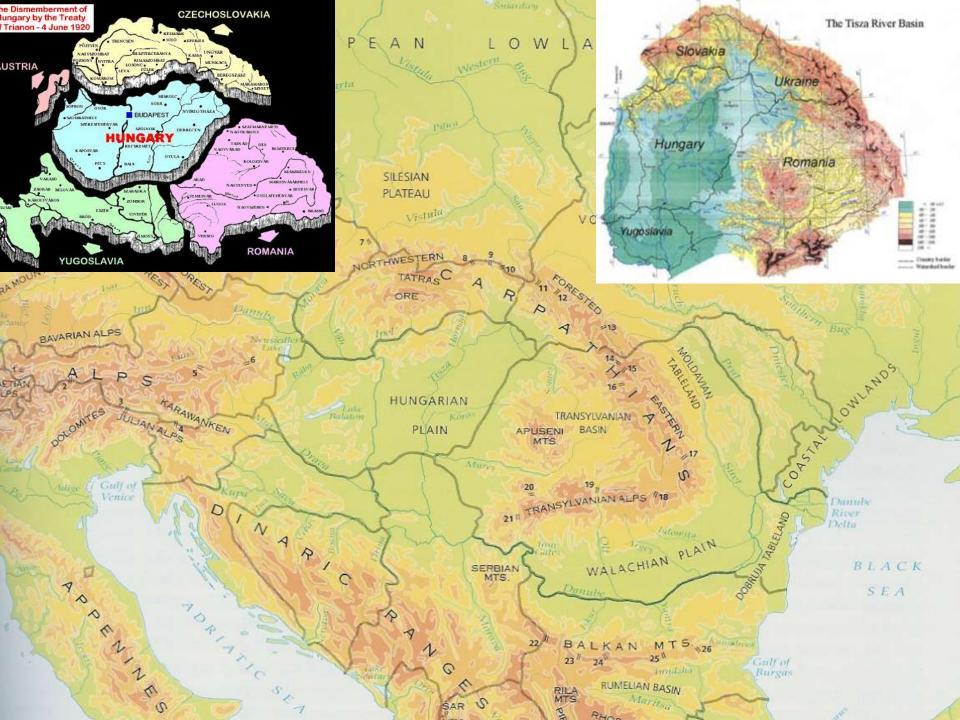
Riparia riparia (Linnaeus, 1758)

Sand Martin Bank Swallow





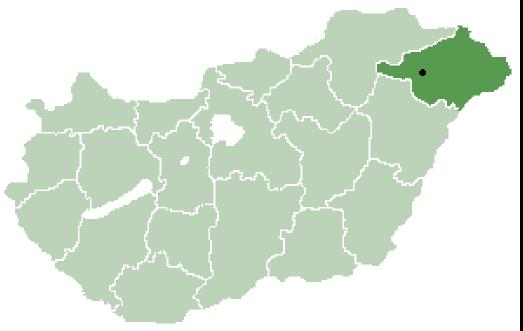




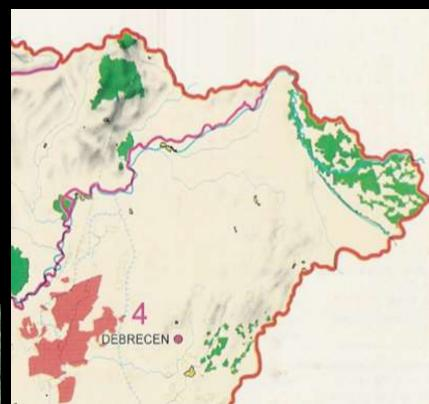
## Hungary and the Upper Tisza Region



## The Upper Tisza Region - Szabolcs-Szatmár-Bereg County

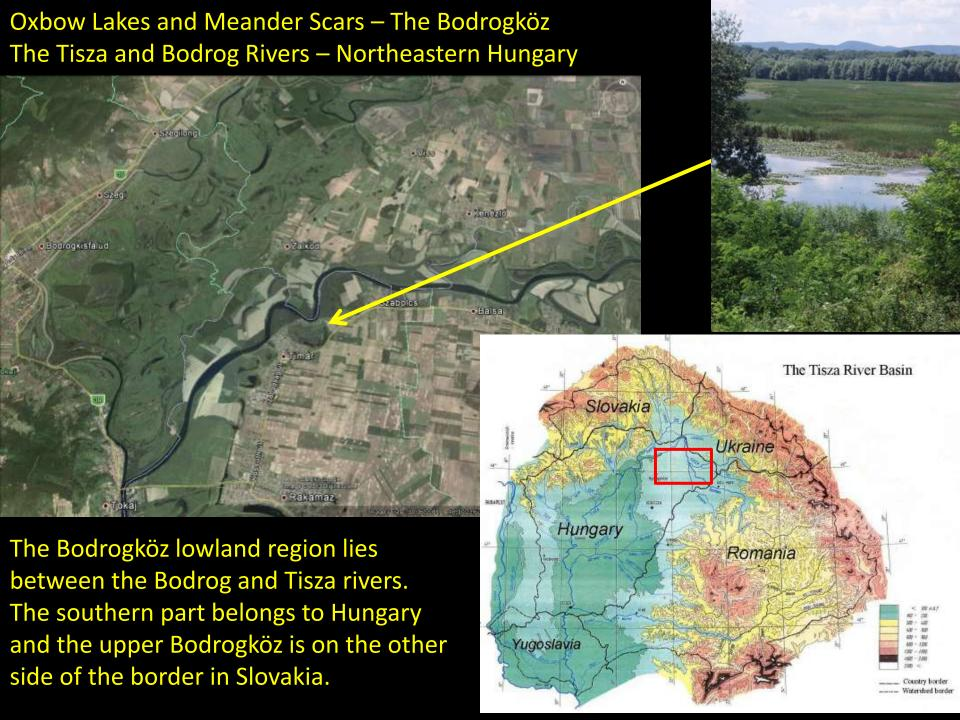






Green – Nature "Protected" Areas Red – Hortobagy National Park

1990





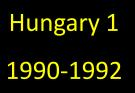
Upper Tisza River Riparian Habitat Forests and Wetlands Biodiversity















## Imre Vass

# Dragonflies and Forests







## Largest Riparia riparia Breeding Colonies in Europe - Dr. Tibor Szép



Magyar Madártani és Természetvédelmi Egyesület

Dr. Szép Tibor programvezető, MME











# THINKING GLOBALLY THE PEACE CORPS JOINS IN

Can teaching English help the upper Tisza?

by Judy Braus

hen it first flows into Hungary from the Soviet Union, the Tisza River is relatively clean—especially when compared

to its infamous neighbor, the Danube. But before long the water quality of the Tisza begins to plummet.

The Szamos and Kraszna rivers, flowing from Romania, dump heavy metals, phosphates, and other pollutants into the Tisza as it makes its way south. At Tokaj, near the lower end of the Upper Tisza, the Bodrog River, flowing from Czechoslovakia, dumps more tainted water. And along its 600-kilometer path through Hungary, the Tisza relentlessly receives in-country pollution, including waste and run-off from chemical factories, power plants, and agricultural fields.

Pollution of the Tisza River is just one example of many serious environmental problems facing Hungary. Like the rest of Central Europe, the country suffers from acid rain, smog, hazardous waste disposal, habitat destruction, and other environmental problems. But there is a bright spot in the doom and gloom of the pollution and degradation. Armed with enthusiasm and innovative ideas and backed by an agency-wide commitment to environmental education, U.S. Peace Corps volunteers have begun tackling environmental problems at the grass roots level, working in camps, schools, and communities across Hungary.

An environmental education workshop conducted in the dead of winter in a small town near the Czechoslovakian border gave many volunteers their first opportunity to get involved with Hungary's environmental problems. During the workshop, more than 60 volunteers working as English teachers and their Hungarian colleagues took part in sessions focusing on air and water pollution, solid waste, and natural resource issues-as well as on teaching strategies for incorporating environmental education into their English teaching lesson plans. They also studied strategies for motivating

students to get involved in local environmental issues and for helping students develop lifelong problem-solving skills.

As a result of the workshop, many of the volunteers immediately began incorporating environmental topics into their daily lesson plans. During site visits, Kathryn Rulon, Associate Peace Corps Director for Education, found that volunteers were successfully using environmental content to teach English, encouraging student creativity, and empowering students to make a difference: "I couldn't believe how many of the volunteers were creatively adapting environmental content to match the interests and concerns of their students. I'd walk into classrooms and the students would be debating energy issues, writing environmental poetry, or performing pollution raps. Environmental education and English teaching are a natural fit!"

Several volunteers also took the activities and lesson plans developed during the workshop to camp. They



On assignment in Hungary, Peace Corps volunteers teach English and environmental literacy at the same time.

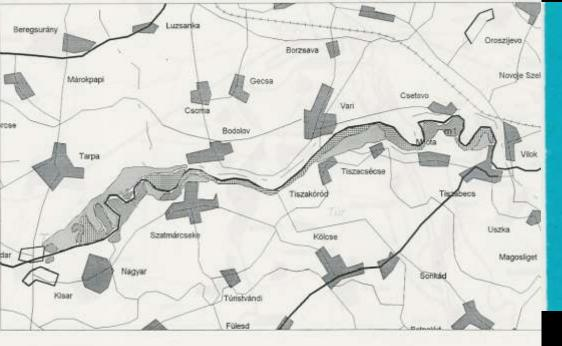
PEACE CORS

1991

As for the problems in the upper Tisza River, one Peace Corps volunteer, Kevin Anderson, channeled his concern into a concrete proposal for action. Before the workshop, Kevin had been working with the Nyireghyaza Chapter of the Hungarian **Ornithological and Nature Protection** Society to band sand martins and also to organize a summer environmental camp. Through his work, he discovered that the Upper Tisza not only supports the largest colony of sand martins in Europe, but it is also rich in forest and wetland habitats that provide homes to some of the most diverse wildlife in the country. He realized that a public awareness campaign would be important, given that many of his neighbors in the rural town of Nyireghyaza consider the area an undeveloped "wasteland" that would be more useful if it were developed.

53









Valuable natural area



variable natural a

Natural area

Regeneration area

Riparian Habitat Mapping Project 1991

225km along the upper Tisza River







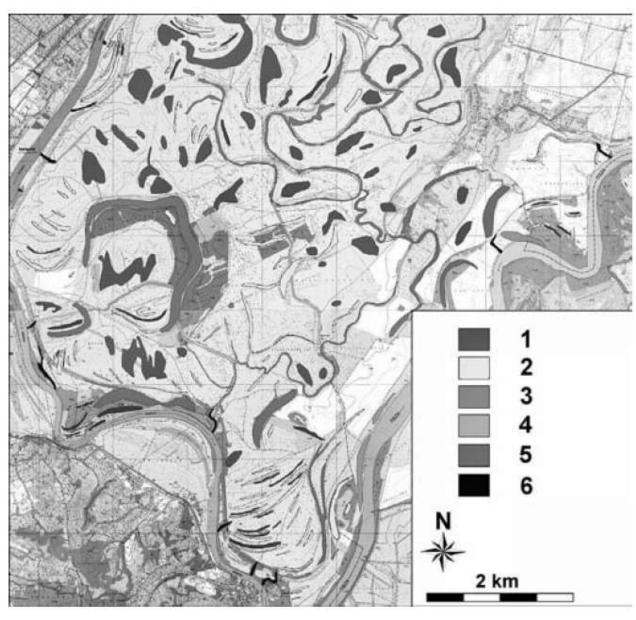
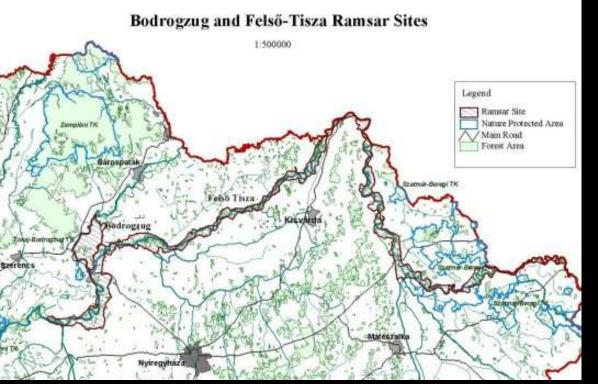


FIG. 2 - Landforms of the SW Bodrogköz (In: Szabó & *alii*, 2004). 1:
fluvial ridge, 2: swale, 3: abandoned cut-offs, 4: present natural levee, 5: backswamps, 6: (remnants of) one-time flood-plain ditches.





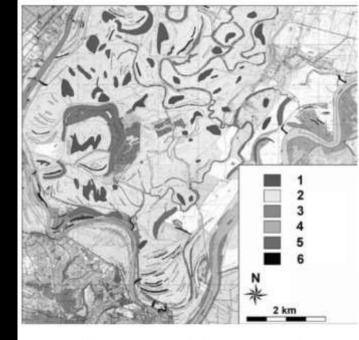


FIG. 2 - Landforms of the SW Bodrogköz (In: Szabó & alii, 2004). 1: fluvial ridge, 2: swale, 3: abandoned cut-offs, 4: present natural levee, 5: backswamps, 6: (remnants of) one-time flood-plain ditches.


> Upper Tisza River in northeastern Hungary. Now a crossborder UN Ramsar Wetland of International Importance



Tisza River Ecological Research Center Established 2002 Szabolcs, Hungary







Twee Station of the RIPARIA Ecological Research Group (RÖK) Nonghina Load Chapter of the Hungarian Ornithological and Nature Conservation Society (MRE) BirdLife Hungary

WALLEGERE SERVER SERVER SERVER LAW

Next Dr. Log Ther Science (1974) 101 435 Science (1974) 101 435 Science (1974) 101 101 Cim. MHE RÖK Madärvärta Saabalias Szabalias ol. 28 4467



Magyar Madártani és Természetvédelmi Egyesület








Life at the Edge

Riparia riparia (Linnaeus, 1758)

Sand Martin Bank Swallow





Riparian Zone = Waterway Margins Proper Functioning Condition







