#### Earth Camp

# Living Over Caves in Austin

Nico M. Hauwert, Hydrogeologist and Susan Wall, Education Coordinator

City of Austin Watershed Protection and Development Review Department

#### This is what Austin looked like 75 million years ago.



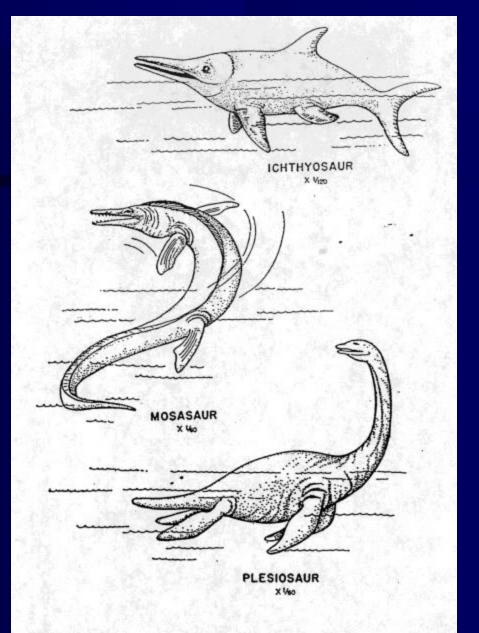


FIGURE 4 Cretaceous marine swimming reptiles whose remains have been found in the Austin area (from Matthews, 1960)

## Georgetown Clam



75 million years ago there were about 10 volcanoes in Austin.



#### Calcite Mineral Makes Up Limestone Rock



#### Dissolution of Limestone Rock



## Karst Aquifer



# Creekwater Disappearing into Dry Fork Sink on Tributary of Williamson Creek



#### Whirlpool in Onion Creek



#### Airman's Cave on Barton Creek



#### Mexican Free-Tailed Bats



### Going Inside a Cave



### Pit in Midnight Cave



#### Slimy Salamander



#### Cave Cricket



#### Cave Beetle




# Stalactites, Stalagmites and Columns



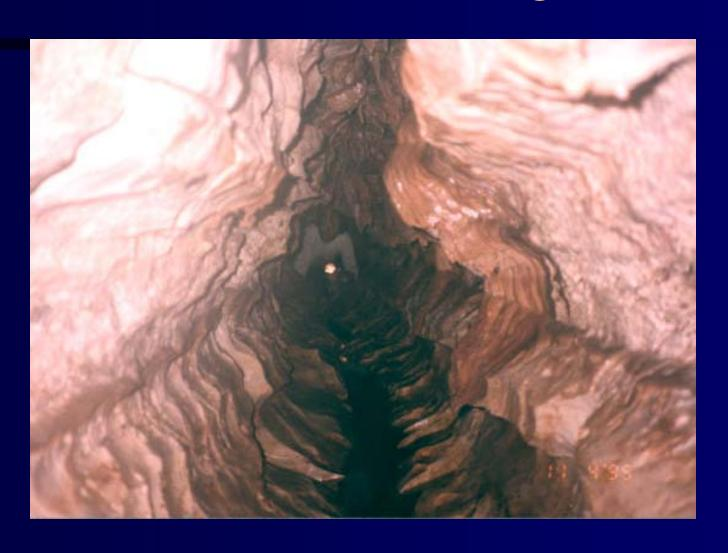
### Millipede



# Blowing Sink Cave Large Cave Passage Carved Out by Water




### Wet Cave Passage



# Cave Stream in Blowing Sink Cave 254 Feet Below the Surface



### Pool in Midnight Cave



### Endangered Barton Springs Salamander





#### Salamander Larvae



## Isopods



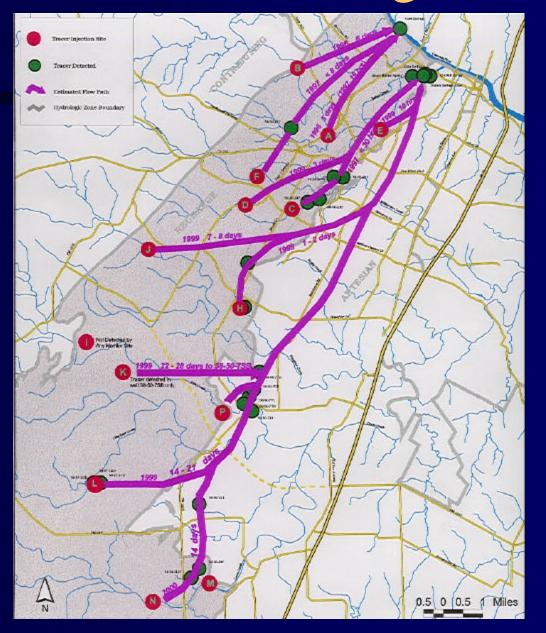
#### Groundwater Coming Out of Spring



### Groundwater Tracing




#### Groundwater Tracing Results



#### Ways You Can Help Reduce Impacts to the Aquifer

- •Use compost for fertilizer.
- •Identify your bugs.
- •Pull weeds instead of using chemicals.
- •Use native plants in landscaping. They require less water, fertilizer, and herbicide to survive.
- •Do not wash harmful substances into storm sewers.
- •Recycle your oil.
- •Promote green spaces around local caves and sinkholes.

#### Karst Preserves in Austin



#### -Goat Cave Karst Preserve

3900 Deer Lane West of Brodie Ln and north of Slaughter Lane.

-Lady Bird Johnson Wildflower Center 4801 LaCrosse Ave. east of Loop 1 and south of Slaughter Lane.

-Village of Western Oaks Karst Preserve

Davis Lane 1 block west of Mopac

(Loop 1) and north of Slaughter Lane.

-Austin Nature Center Cave Tours
327-8181

# Caves in the Edwards Aquifer You Can Go In

- -Inner Space Caverns, IH-35 in Georgetown, exit 259.
- -Wonder Cave, San Marcos, exit 202 from IH-35.
- -Natural Bridge Caverns, between New Braunfels and San Antonio.
- -Cascade Caverns, 3 miles east of Boerne on I-10
- -Cave Without a Name, 6 miles north of Boerne on FM 474