



Proposed Drainage Charge Discount Program

Grow Green – Landscape Professional Training

Feb 17, 2017





Presentation Outline

- 1. Background
- 2. Proposed Rules
- Policy & Guidance (under development)
- 4. Schedule
- 5. Q&A






Rain Barrels connected to gutters

Background - Purpose

- Drainage Charge begins 1982
 - Response to 1981 Memorial Day flood
 - 13 lives lost
 - 35.5 million dollars in damage
- Purpose of Drainage Charge
 - Dedicated source of funding to address flooding, erosion, and water pollution
- What is funded by the Drainage Charge
 - Drainage charge is ~95% of the Watershed
 Protection Department (WPD) funding.
 - FY17 WPD Budget of ~\$93M
 - Operate and Maintain
 - ~1,000 miles of storm sewer
 - ~900 ponds (maintain)
 - ~7,000 ponds (inspect)
 - ~900 miles of creeks/waterways
 - Flood Warning ATXfloods

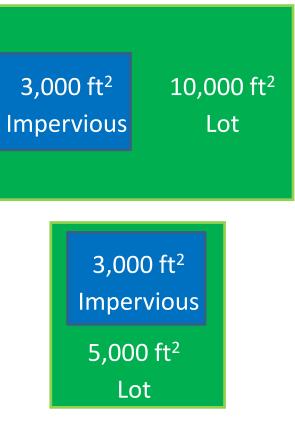




Background – Charge Revision

- Goals of 2015 Drainage Charge Revision
 - Apply to entire property, not units on property
 - Calculated same way for all properties
 - Charge proportional to impact of each property
- Drainage Charge Methodology
 - Charge = Base Rate x Impervious Cover (IC) x
 Adjustment Factor based on percent IC





Background – Why propose a discount?

- Recognize reduction in drainage impact
 - Storing stormwater on your property can reduce the impact of impervious cover
- Provide a way to reduce your bill
 - Customers have options to reduce their other utility bills, why not drainage?
- Reduce damaging effect of stormwater
 - While impact reduction per property may be relatively small, it can have a large cumulative effect



Background – AWU

- Currently, AWU offers a rainwater harvesting system rebate
 - \$0.50/gallon for non-pressurized system (rain barrels)
 - \$1.00/gallon for pressurized system (cisterns with pumps)
 - Up to ½ of equipment cost, \$5,000 maximum
- And, a WaterWise rainscape rebate
 - \$0.30/sq.ft., 100 sq.ft. minimum
 - \$500 maximum
- More info at: http://www.austintexas.gov/department/ water-conservation-rebates



Background – Discount Research

• Benchmarking

- Of 48 communities benchmarked, about 2/3 have credits, 1/3 have rebates
- Two TX Cities with recent
 Drainage charge changes
 - Houston By volume, \$0.10/barrel/month
 - San Antonio By water quality volume, up to 30% of charge, commercial only



Background – Discount Research

Equity and Cost of Service Assessment

- EPA found limited flood benefits from Green Infrastructure
- Austin-area studies showed on-site controls had relatively small flood control benefits and high costs
- On-site controls generally accepted to have water quality benefits, but little flood control benefits
 - Capacity may not be available in back-to-back storms
 - Cost of Service benefit to Drainage Utility expected to be very small
- Some properties store more stormwater than legal requirements
- Proposal
 - Allow credits based on stormwater controls that exceed legal requirements, allowing up to 50% reduction of impervious cover.



INCENTIVE MECHANISMS

Background – Code Changes


• Council passed Code Changes Aug 4, 2016

15-2-7-MONTHY DRAINAGE CHARGE

- (C) The director may credit the monthly drainage charge based on voluntary installation of on-site stormwater control measures that exceed the applicable requirements of City Code, state law, or a development agreement with the City. A credit under this subsection:
 - (i) may not exceed an amount equivalent to a 50% reduction in the square feet of impervious cover under the formula established in Subsection (B) of this section; and
 - (ii) must be based on criteria, established by administrative rule, that tie the amount of the credit to the overall value of voluntary stormwater control measures in reducing runoff from the benefited property.

- Applicability / Eligibility
 - Applicants must be a current drainage utility customer or a tenant of the benefitted property.
 - If any permit or approval for SCM is required, applicant must show evidence of approval.





• Types of Controls

- Only SCMs currently in Drainage Criteria Manual and Environmental Criteria Manual are eligible
 - Rain Barrels and Cisterns
 - Rain Gardens
 - Detention and Water Quality Ponds
 - Retention/Irrigation Systems

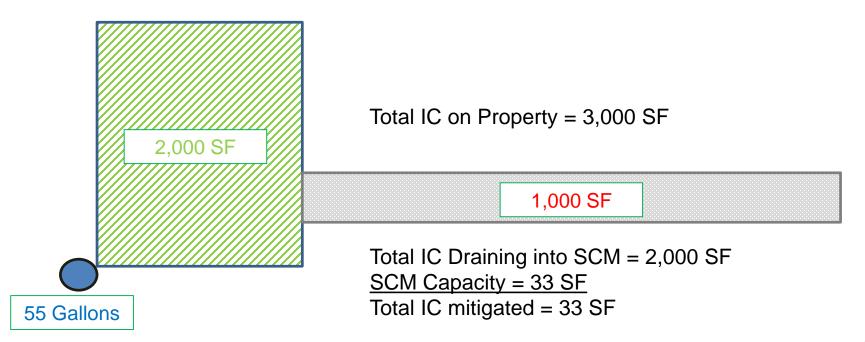




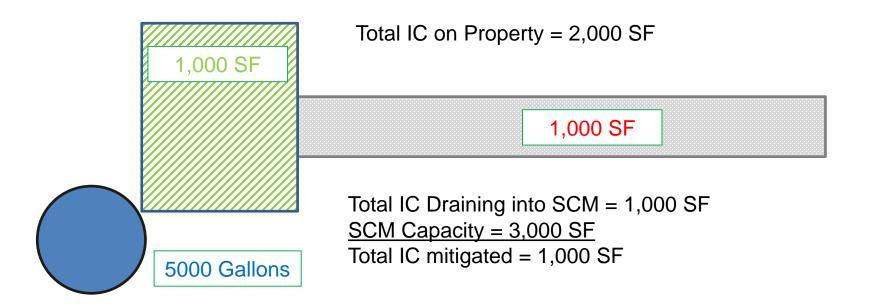


- Calculation
 - The amount of the discount will be limited to the impervious surface area that is mitigated by the SCM.

Example: SCM too small to capture all the IC that drains to it



Example: SCM has more capacity than the IC draining to it



• Inspection and Maintenance

- Customers receiving discount must service and maintain SCM in order to retain discount.
- Information found to be inaccurate may result in loss of discount or back debit.
- Timeline
 - Discount is valid for two years starting on date of approval. To renew discount, customer must complete renewal process.







Sediment in Rain Garden

- Credit based on capture volume offsetting runoff from Impervious Cover (IC)
- 0.6 sqft of IC / gallon of SCM
- Available to all land uses

Stormwater Control Measures (SCM) ₹ 3,500 3300 Cover Reduction (sq 3,000 2,500 2250 2,000 1500 1,500 Impervious 1,000 660 500 330 66 33 0 55 110 550 1,100 2,500 3,750 5,500 Stormwater Control Measure Volume (gallons) 16

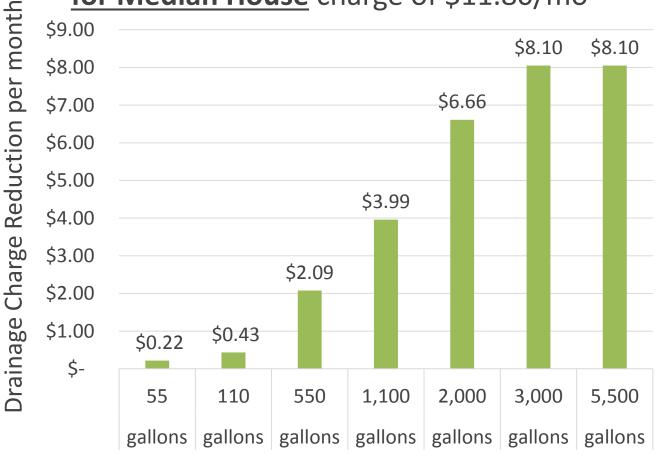
Impervious Cover Reduction from

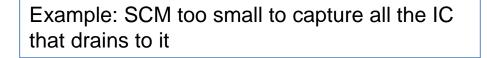
<u>Median House</u> <u>Examples</u>

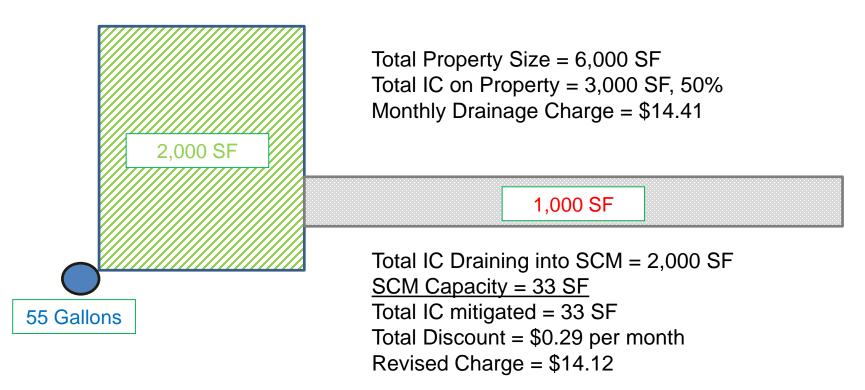
(3,100 sqft IC, 37% IC)

- Volume of one standard 55 gal Rain Barrel translates to \$0.22 per month savings
- 3,000 gal cistern could negate up to half the IC, thus 69% of the charge, though installation cost ~\$3,500

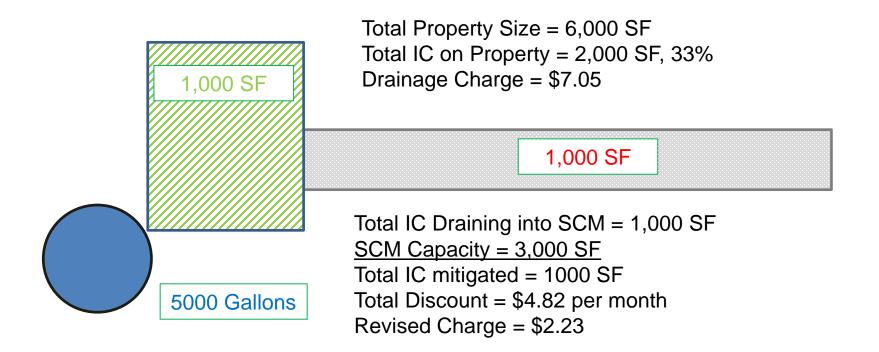
Incentive for On-Site Stormwater Control for Median House charge of \$11.80/mo







Example: SCM not mitigating to capacity



Policy & Guidance - How To Apply

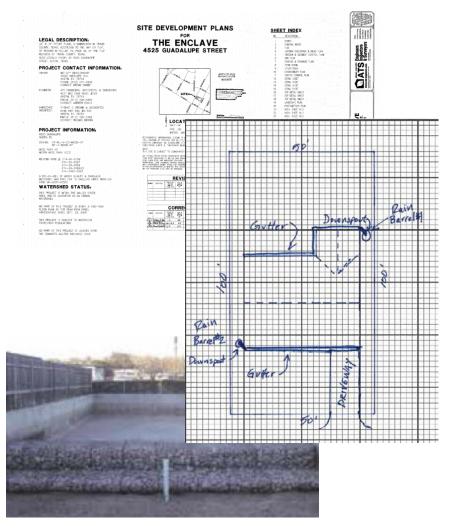
• Applications can be submitted online or mailed and should include:

- Customer Information
- Type of SCM
- Volume of SCM
- Area that feeds SCM
- Image of SCM

	DRAINAGE [DISCOUNT APPLICATION	FORM		
APPLICANT INFORMATION					
Name: Last		First	Date		
Utility Billing Address		Apartment/Unit #	Apartment/Unit #		
City		State	ZIP		
			E-mail Address		
Utility Account No					
Has Your SCM been approved AW	/U rebate program Yes No				
Include attached documentation (pi	hotos and SCM layout)				
SCM TYPE	GALLONS	IMPERVIOUS COVER MIT	IGATED	_SQUARE FEET	
SCM TYPE	GALLONS	IMPERVIOUS COVER MIT	IGATED	_SQUARE FEET	
SCM TYPE	GALLONS	IMPERVIOUS COVER MIT	IGATED	_SQUARE FEET	
	TOTALGAL	LONS TOTAL	SQUARE I	FEET	
DISCLAIMER AND SIGNATUR	RE				

Policy & Guidance - How To Apply

- Applications may also include:
 - Proof that the SCM exceeds legal requirements for property
 - Typically for detention/WQ ponds
 - If required, evidence of permit approval
 - Sketch or plan of SCM layout may be required based on amount applied for



Policy & Guidance - Maintenance

Stormwater

Management

Maintenance Guidelines

GREEN STORMWATER INFRASTRUCTURE

MAINTENANCE MANUAL

RAIN GARDENS

The Contract of the Party

and the second second second second

BIOFILTRATION

VEGETATIVE **FILTER STRIPS**

new developments in Austin are required to truct on-site storm water controls (ponds) to ent flooding, crosion, and pollution of our creeks lakes. These controls slow down stormwater to reduce stream flooding and erosion or filter water so that pollutants upped in the pond rather than traveling to waterways. This ure provides general maintenance guidelines to help you iy with City of Austin requirements.

fits of Frequent Inspection and Maintenance: -maintained control is more attractive and best serves its 3 se of flood reduction and/or water quality protection. ar maintenance will reduce the need to rebuild a control that led and will reduce the risk of fines for non-compliance with ment regulations. Please join us in providing a safer and healthier environment.



earth-wise guide to **Rain Gardens** Keeping Water on the Land

rden? on is a shallow epression designed to filter runoff from hard) surfaces like roofs. nd driveways. Rain usually planted with two plants and grasses nly provide an attract the yard, but also help and protect

ves a rain help? ecomes increasingly tative landscapes are th impervious surfa rainwater from cos ground. Stormwate g up pollutants from d carrying them to our s rapidly flowing water d crosion.

a rain garden it to on the land. Rain th their shallow depres-re stormwater and proural infiltration into the rovides water for the or other hard surfacer and cipe maintain a conf water in our stream sundwater. They also sut pollutants includ-rs, pesticides, oil, heavy other chemicals that rwise reach our creeks rm drains or drainage reducing the quantity at runs off your prop ding and erosion

vgreen.org



Create A Rain Garden in Six Steps

Find the Right Location Observe the flow of w

Select an area on gently sloping or

call 1.800-DIG-TESS (344-8377) to



Timeline / Next Steps

- February 2017
 - Public Comments due Feb 4
 - Rule Adoption end Feb
- April 2017
 - Draft Policy & Guidance Documents
- Spring-Summer 2017
 - Begin Accepting Applications for Discounts

Questions?

Saul Nuccitelli Saul.Nuccitelli@austintexas.gov (512) 974-6550



